OXFORD MAYOR AND COUNCIL REGULAR SESSION JULY 10, 2023 – 7:00 P.M. CITY HALL – 110 W. CLARK ST. OXFORD, GA 30054 A G E N D A

- 1. Call to Order Mayor David S. Eady
- 2. Motion to accept the Agenda for the July 10, 2023 Mayor and Council Regular Meeting.
- 3. Consent Agenda

Minutes will be available at the next Regular Session

- 4. Mayor's Report
- 5. Citizen Concerns
- **6.** *Review of City Fees, Tariffs, and Fines: Please see attached for discussion and review.
- 7. *Third Amendment to the Power Purchase Contract: As you may recall from the June 27 email, there is an opportunity for more solar capacity at the same terms we agreed to in the Second Amendment by considering the Third Amendment for solar capacity. Currently there are eight participants who have elected to sign Amendment # 3. The estimated kW for Oxford is approximately 53 kW. Should one of the eight not approve this amendment, their allocation will be divided among those remaining per entitlement shares. Attached you will find the Third Amendment to the Power Purchase Contract (PPC) with the highlights noted in the MEMO on page 1 of the PDF entitled "007 48_Oxford THIRD AMENDMENT TO THE POWER PURCHASE CONTRACT."
- **8.** *Authorization for the City Manager to accept the Improving Neighborhood Outcomes in Disproportionally Impacted Communities Terms and Conditions: This acceptance is due by July 14, 2023. The grant award is \$2,200,000 with a match of \$1,315,398. For the FY 2024 budget, \$200,000 has been budgeted towards this match. It is anticipated the total match would be spent over two fiscal years. The local money is meant to pay for: utility pole relocation, construction contingency, right-of-way/easements, survey, engineering, permitting and construction administration while the grant would cover the construction costs.
- 9. *Funding Request: Archway Partnership Opportunity for Newton County and the City of Oxford: Mayor Eady is currently serving as vice-chair of Newton County Tomorrow (NCT), which has received an opportunity to participate in UGA's Archway Partnership Program. There will be a full-time professional, employed by UGA, working at The Center to facilitate initiatives/projects and leverage resources from UGA (and beyond).

To capitalize on this opportunity, each NCT contributing entity—county, cities, school system, Newton Co. Water and Sewerage Authority, Chamber of Commerce, etc.—is being asked to increase their funding to cover an annual cost of \$70,000 that is doubled by UGA with \$140,000 match in resources and support. Oxford's annual contribution to NCT is currently \$3,600; this would increase our annual contribution to \$6,776 (an additional \$3,176/year).

- **10. *Invoices** Council will review the city's recently paid invoices over \$1,000. Invoices will be available at the next Regular Meeting.
- 11. *Item For Discussion Review of Millage Rate for the FY 2024 Budget. The increase in the value of the Property Digest means we have a tax increase of 18.84% if we leave the millage rate at the current 5.444. For the City to be revenue neutral and not have a tax increase, the Rollback Millage Rate would be 4.581. Any millage rate over 4.581 will have to three Public Hearings: July 17 9:00 AM and 6:00 PM and August 7 at 6:00 PM. Our final vote on the millage rate would be on August 7 at 7:00 PM.
- **12. Executive Session -** An Executive Session could potentially be held for Land Acquisition/Disposition, Addressing Pending or Potential Litigation, and/or Personnel.

13. Adjourn

*Attachments

CITY FEE SCHEDULE

Adopted: <u>1/6/2014</u>

Dishonored Check Fee (each)	30.00
Businesses General	
Occupation Taxes for all businesses annually	40.00
Occupation Taxes for all businesses annually other than insurance companinumber of employees) • 1-10 employees \$20.00 • 11-20 employees \$40.00 • 21-30 employees \$60.00 • 31-40 employees \$80.00 • 41-50 employees \$100.00 • 51+ employees \$200.00	ies (based on
Insurance Company License Fee (paid annually)	40.00
Court Costs Fines - Schedule Attached (fees subject to Judge's discretion) (3/15/17 2/20/2023) Copy of Police Accident Report (first copy free) Additional Copies	3.00
Miscellaneous Police Report (first copy free)	3.00
Elections	
Qualification Fees:	
Mayoral Candidate Fee is 3% of prior year annual salary	3%
Council Post Candidates Fee is 3% of prior year annual salary	3%
Facsimile (Fax)	
Facsimile to Local Destination per Page	.10
Facsimile to Long Distance (out of area code) Plus .10 per page	1.00 .10
Farmer's Market	- '
Permit processing fee Vendors must obtain a permit and complete a release form. Permit is for one year.	5.00
 Market is open to farmers and gardeners from Newton County or of a county contiguous to Newton (Rockdale, Walton, Morgan, Jasper, Butts, 	

— or Henry). Sales are permitted during the daylight hours on Monday	
— through Saturday from dawn to dusk. Growers will be allowed to occupy	,
— up to 100 square feet (10' x 10') of space. Sellers are responsible for own	n
— displays.	
Rental of City Property	
Rental Fees for West Clark (City Hall) Community Center (schedule	Schedule
attached) Rental Fees for City Green - 917 Emory Street – price per day	attached
Non-Profit and Government Entities exempt from fees	500.00
Rental Fees for Asbury Street Park Pavilion	
Non-Commercial Use	
 \$50 for two (2) hours 	
 \$25 for each additional hour 	
 \$50 cleaning deposit required (refundable if property clear 	ned to original
state)	
 Commercial/Government Use \$100 for two (2) hours 	
\$50 for each additional hour	
 \$50 cleaning deposit required (refundable if property clear 	ned to original
state)	
Rental Fees for Old Church	
o \$1,000 for four (4) hours	
 \$250 for each additional hour \$500 cleaning deposit required (refundable if property cleaned to original 	state
Public Records	State
r ubiic records	
Notary Fee per Notarial Act	2.00
Photocopies – each page	.10
Reproductions other than photocopies – each page	.10
Search fees - the hourly rate of the lowest paid, full-time employee who, in	1 13.21
the discretion of the custodian of the records, has the necessary skill and	Varies
training to perform the request	Varies
Documents written to disk or external drive device - each	4.00
Utilities	
Deposits	
Homeowners/Property Owners	
Water Only	50.00
Water & Sewer	100.00
Electric & Water	150.00
Electric/Water/Sewer	150.00

Commented [MB1]: Amounts are placeholders to start conversation.

	Renters/Leasing	
	Water Only	50.00
	Water & Sewer	100.00
	Electric & Water	500.00
	Electric/Water/Sewer	500.00
Misc	ellaneous Fees	11.
	Electric Saw Service for New Construction (non-refundable)	100.00
	Final Notice (mailer notice of late payment disconnect)	25.00
	Reconnection Fee for Non-Payment (Disconnection for delinquency and reconnection fee) In addition to past due billing, late charges and final notice fee No reconnect for non-payment after 4:30 p.m.	50.00
	Security Light Fee (9.00 plus tax 0.63)	9.63
	Property Owner request for connect/disconnect for Rental (no refund) In addition to usage on the meter at the current rate structure. A refundable deposit will be required as it applies to services at the location.	50.00
	Late Fee – as percentage of total amount delinquent	10%

Credit Card Processing Fees

- In Office 3.5% of transaction (minimum \$1.50)
- Online
 - Utility bills 3% of transaction
 - Citations 6% of transaction

Sanitation Solid Waste/Recycling Removal Fees

Where sanitation solid waste/recycling removal services are provided, are due on all properties with active services (No Exceptions).

- Fee includes recycles and yard waste not in excess (attached schedule).
- Fee is a flat rate of \$20.00 \$30.00 per roll cart.
- Additional carts are \$20.00 \$30.00 for each extra cart.
- Two (2) 18-gal. recycle bins are provided for each household included in the solid waste fee.
- Large recycling roll cart \$9.00 per month
- Bulk Item/White Goods Removal \$25 per item (max 2 per address per week)

Excessive Yard Waste

Commented [MB2]: Note: Fee Schedule was not updated when Solid Waste fee was increased to \$23.00 per roll cart.)

	Yard waste to include leaves, grass clippings, brush, shrub trimmings, or limbs less than 3" in diameter in the amount of 6 cubic yards (one pickup truck load) will be collected by the city at no additional charge. Any customer seeking collection for an amount in excess of six (6) cubic yards will be billed as determined by the Superintendent of Public Works for a fee not less than 50.00 and not more than \$200. Fee to be paid at time of obtaining permit.	50.00 – 200.00
Hydı	rant Meter	
	Refundable Deposits upon return of meter. Homeowners with pools are encouse hydrant meter, as billing adjusts for filling swimming pools are not permit	U
	Residential	100.00
	Commercial	200.00
	A service charge of \$3.00 per day rental fee plus fee per thousand gallons used (based on current water rate structure)	
Utili	ties	
	Electric Rates (see attached rate tariff) (12/1/14) (9/1/16) (4/28/2020)	
	Water Rates (see attached rate tariff) (revised 9/12/16)	
	Sewer Rates (see attached rate tariff)	
Yard	Sale Permits	
	Vendors must obtain a permit. Ordinance allows two (2) yard sales annually per property. Permit processing fee	3.00
Тар	Fees	
	Fee by size and type of service	



IN THE MUNICIPAL COURT OF THE CITY OF OXFORD

STATE OF GEORGIA

IN RE:		
)	
)	STANDING ORDER
INCREASES IN FINES, FEES, COSTS)	(CITY ORDINANCES)
FOR VIOLATORS;)	,
AND FOR MUST APPEAR,)	
LICENSE SUSPENSIONS &)	
BENCH WARRANTS)	

STANDING ORDER REGARDING CITY ORDINANCE VIOLATIONS

IT BEING BROUGHT TO THE ATTENTION OF THIS COURT; that the last increase of scheduled fines for city ordinance violators who are accessed fines in this court was by previous order of this court on March 15th, 2017, and...

The court having made inquiry of the fine schedule(s) of other adjacent and nearby jurisdictions and municipalities, and...

The court wishing to give direction and impart uniformity in its policies regarding the necessity of certain parties who must appear for certain municipal ordinance citations, and...

The Oxford City Charter, which created and enabled the Oxford City Court, expressly provides that this Municipal Court may fix punishments/fines for city ordinance offenses within its own jurisdiction.

WHEREFORE, IT IS HERBY ORDERED, effective 12:01 A.M. E.S.T., January 1st, 2023, the new fine schedule, as amended (2 pages attached hereto as Exhibit B – Ordinance Violations and those fine amounts listed thereon) shall be in effect. The fine schedule attached hereto is specifically incorporated into and made a part of this Order.

IT IS FURTHER ORDERED, that those offenses designated "MUST APPEAR" shall require the offender to appear in person on their court date, and shall not be allowed to pay fine(s) or forfeit bond in lieu of appearing in Oxford Municipal Court. Bench Warrants shall not be issued on city ordinance violations except by the express order of the Oxford Municipal Judge.

Sport

FINALLY, IT IS HEREBY ORDERED, that the new fines and procedures set out herein shall be assessed only to those offenders who are cited, ticketed, or arrested for alleged violations occurring on or after 12:01 A.M. E.S.T. January 1st, 2023.

So ordered this 20th day of February, 2023

NUNC PRO TUNC, JANUARY 1, 2023

STEVEN A. HATHORN, Judge

Oxford Municipal Court

City of Oxford Cash Bond Listing City Ordinances - Exhibit B



JW NBR	CODE	VIOLATION DESCRIPTION	Must Appear	AMOUNT	PROC-FEE
625	CO-18-106	NUISANCE STRUCTURES/UNFIT DWELLING		240.00	10.00
572	CO-18-11	WEED & OTHER DEBRIS		239.00	10.00
545	CO-18-12	LITTERING		525.00	10.00
546	CO-18-142	NOISE VIOLATION 300 FT		165.00	10.00
547	CO-18-143	NOICE VIOLATION 100 FT		165.00	10.00
548	CO-18-144	NOISE VIOLATION APTS ETC		165.00	10.00
549	CO-18-146	NOISE VIOLATION LANDSCAPE EQUIPMENT		165.00	10.00
550	CO-18-147	NOISE VIOLATION CONSTRUCTION		165.00	10.00
551	CO-18-148	NOISE VIOLATION COMMERCIAL		165.00	10.00
552	CO-18-149	NOISE VIOLATION ANIMALS		165.00	10.00
565	CO-18-2	PROP CONSTITUTING MENACE/FIRE HAZZARD	Y		/ judge
566	CO-18-3	GENERAL CLEANLINESS	Y	240.00	
524	CO-18-36	ACCUMULATION OF JUNK 2ND OFFENSE	<u> </u>	691.00	10.00
525	CO-18-36	ACCUMULATION OF JUNK 3RD OFFENSE		1317.00	10.00
544	CO-18-36	ACCUMULATION OF JUNK 1ST OFFENSE		151.00	10.00
624	CO-18-5	ODOR		240.00	10.00
560	CO-18-68	JUNK VEHICLES PROHIBITED		239.00	10.00
553	CO-20-1	DISORDERLY CONDUCT		678.00	10.00
554	CO-20-2	PUBLIC DRUNK		230.00	10.00
555	CO-20-3	DRINKING IN PUBLIC		158.00	10.00
556	CO-20-4	LOITERING/PROWLING		825.00	10.00
505	CO-20-41	PUBLIC INDECENCY		273.00	10.00
J59	CO-20-45	DISORDERLY HOUSE COUNT 1		239.00	10.00
570	CO-20-45a	DISORDERLY HOUSE COUNT 2		473.00	
571	CO-20-45b	DISORDERLY HOUSE COUNT 3		707.00	
500	CO-20-64	DISCHARGING FIREARM IN CITY LIMIT		678.00	
557	CO-20-65	DISCHARGING FIREWORKS/FIRECRACKERS		90.00	
558	CO-20-8	DESTRUCTION OF CITY PROPERTY		349.00	
574	CO-22-19	LITTERING PROHIBITED		510.00	
576	CO-22-20	WEAPONS PROHIBITED		678.00	
577	CO-22-21	THROWING OBJECTS PROHIBITED		678.00	
578	CO-22-23	IMPROPER PERSONAL CONDUCT		678.00	
579	CO-22-24	FIRES RESTRICED		678.00	
580	CO-22-25	DAMAGE/REMOVAL OF PROPERTY/VEGETATION		678.00	
581	CO-22-26	GLASS CONTAINERS PROHIBITED		678.00	
582	CO-22-26(a)	PAINT PROHIBITED		500.00	
583	CO-22-27	POSSESSION ALCOHOLIC BEVERAGES IN/ON PARK/TRAIL		230.00	
584	CO-22-28	UNAUTHORIZED VEHICLES		338.00	
585	CO-22-30	ILLEGAL PARKING		207.00	
586	CO-22-31	COMMERCIAL ACTIVITY RESTRICTED		207.00	
587	CO-22-32	RESTRICTED HOURS		300.00	200010
588	CO-22-33	GOLFING PROHIBITED		205.00	
589	CO-22-34	ANIMALS RESTRICTED		118.00	
590	CO-22-34(a)	VICIOUS ANIMALS RESTRICTED		250.00	
591	CO-22-36	USE/POSSESSION CONTROLLED SUBSTANCE PROH		995.00	
92	CO-22-37	CAMPING PROHIBITED		300.00	
594	CO-22-38	HUNTING/TRAPPING PROHIBITED		678.00	13.7.00.30
595	CO-22-39	SMOKING PROHIBITED		158.00	
600	CO-28-3	BASKETBALL GOALS		118.00	



City of Oxford Cash Bond Listing City Ordinances - Exhibit B



CW NBR	CODE	VIOLATION DESCRIPTION	Must Appear	AMOUNT	PROC-FEE
539	CO-34-25	NO THRU TRUCKS OVER TWO AXLES		375.00	10.00
512	CO-34-26	NO THRU TRUCKS/GROSS WEIGHT		375.00	10.00
540	CO-36-19	METER TAMPERING	Y	710.00	10.00
573	CO-36-93	SEWER CONNECTION VIOLATION	Y	7,75,65	10.00
542	CO-4-115	ANIMAL RUNNING AT LARGE		118.00	10.00
623	CO-4-118	RESTRAINT DOG - TETHERING		118.00	10.00
543	CO-4-120	VICIOUS DOG		250.00	10.00
602	CO-4-139	RABIES VAC REQUIRED FOR DOGS	Y	135.00	10.00
629	CO-4-89	HUMANE TREATMENT OF ANIMALS	Y	100.00	10.00
609	CO-4-90	LIVESTOCK, FOWL		150.00	10.00
527	CO-40-505-2B	STORAGE CONTAINERS IN YARD (1)		239.00	10.00
633	CO-40-505-2B	STORAGE CONTAINERS IN YARD (2)		250.00	10.00
634	CO-40-505-2B	STORAGE CONTAINERS IN YARD (3)		375.00	10.00
635	CO-40-505-2B	STORAGE CONTAINERS IN YARD (4)		500.00	10.00
636	CO-40-505-2B	STORAGE CONTAINERS IN YARD (5)		625.00	10.00
561	CO-40-535	JUNK VEHICLES INCLUDING TRAILERS		239.00	10.00
628	CO-40-545	VEHICLE STORAGE OVER 24 HOURS		239.00	10.00
562	CO-40-926	VIOLATION OF SIGN ORDINANCE		695.00	10.00
563	CO-50-40	VIOLATION OF CUSTOMARY HOME OCCUPATION		1010.00	10.00





IN THE MUNICIPAL COURT OF THE CITY OF OXFORD STATE OF GEORGIA

IN RE:		
)	
)	STANDING ORDER
INCREASES IN FINES, FEES, COSTS)	
FOR VIOLATORS;)	
AND FOR MUST APPEAR,)	
LICENSE SUSPENSIONS &)	
BENCH WARRANTS)	

STANDING ORDER

IT BEING BROUGHT TO THE ATTENTION OF THIS COURT; that the last increase of scheduled fines for criminal violators who are accessed fines in this court was by previous order of this court on March 15th, 2017, and...

The court having made inquiry of the fine schedule(s) of other adjacent and nearby jurisdictions and...

The court being aware of certain changes in Georgia Law regarding mandatory versus discretionary suspension of Georgia Drivers Licenses when an offender fails to appear as ordered, when cited by the Oxford Police Department or other local authority, returnable to this court, and...

The court wishing to give direction and impart uniformity in its policies regarding the necessity of certain parties who must appear for certain citations, and...

The court desiring to establish a definite schedule and guidelines regarding the issuance of bench warrants for failure of offenders to appear, and for other good cause shown, the court finds and orders as follows;

The Oxford City Charter, which created and enabled the Oxford City Court, expressly provides that this Municipal Court may fix punishments/fines for offenses within its own jurisdiction.

WHEREFORE, IT IS HERBY ORDERED, effective 12:01 A.M. E.S.T., January 1st, 2023, the new fine schedule, as amended (pages attached hereto as Exhibit A and those fine amounts listed thereon) shall be in effect. The fine schedule attached hereto is specifically incorporated into and made a part of this Order.

Spot



IT IS FURTHER ORDERED, that those offenses designated "MUST APPEAR" shall require the offender to appear in person on their court date, and shall not be allowed to pay fine(s) or forfeit bond in lieu of appearing.

IT IS FURTHER ORDERED, that the clerk of this court or their designee shall generate the appropriate notice of suspension to the Department of Drivers Services, and shall prepare for issuance Bench Warrants according to the schedule incorporated in this order as Exhibit A.

FINALLY, IT IS HEREBY ORDERED, that the new fines and procedures set out herein shall be assessed only to those offenders who are cited, ticketed, or arrested for alleged violations occurring on or after 12:01 A.M. E.S.T. January 1st, 2023.

So ordered this 20th day of February, 2023

NUNC PRO TUNC, JANUARY 1, 2023

STEVEN A. HATHORN, Judge

Oxford Municipal Court

City of Oxfe State Coo

		Send Must Amount process
ash Bond Listing	Codes - Exhibit A	3

CW	CODE	VIOLATION DESCRIPTION	Send to DPS	Must Appear	AMOUNT	PROC-FEE	FTA	BW
7	16-10-24	OBSTRUCTING LAW ENFORCEMENT OFFICERS		>	875.00	10.00		
10	16-10-25	GIVING FALSE NAME/ADDR/DOB TO OFFICER		>	725.00	10.00		
21	16-11-132	FIREARMS: POSSESSION BY A MINOR		Υ				
22	16-11-32	AFFRAY			375.00	10.00		\
24	16-11-36	LOITERING OR PROWLING			825.00	10.00		
56	16-11-39	DISORDERLY CONDUCT			678.00	10.00		
27	16-11-41	PUBLIC DRUNKENNESS			440.00	10.00		
28	16-11-43	OBSTRUCTING HIGHWAYS/STREETS/SIDEWALKS			225.00	10.00		
59	16-11-44	DISORDERLY HOUSE			250.00	10.00		
496	16-13-01	POSSESSION OF DRUG RELATED OBJECTS	Υ	>	995.00	10.00		
615	16-13-2	POSS 10Z OR LESS MARIJUANA	٨	>	1000.00	10.00	>	
32	16-13-2B	VGCSA LESS THAN 1 OZ. MARIJUANA	Υ	>	1000.00	10.00	>	
34	16-13-30A	DRUGS: PURCHASE/POSSESS/HAVE	٨	>	995.00	10.00		
38	16-13-32.2	DRUG RELATED OBJECTS	>	>	995.00	10.00		
49	16-5-60	RECKLESS CONDUCT			475.00	10.00		
55	16-7-20	POSSESSION OF TOOLS FOR COMM. OF CRIME		Υ				
56	16-7-21	CRIMINAL TRESPASS		Υ	350.00	10.00		
09	16-7-52	UNLAWFUL DUMPING			555.00	10.00		
292	16-7-63	ACTIVITIES RELATED TO USE OF FIRE & IGNA			300.00	10.00		
29	16-9-5	FALSE PROOF OF INSURANCE	\	٨				
71	27-1-29	PURCHASING OR SELLING (GAME SPECIES)		٨	425.00	10.00		
122	27-4-74	PURCHASING GAME FISH ILLEGALLY		Υ	175.00	10.00		
130	3-3-23	POSSESSION OF ALCOHOL BY MINOR, 2ND	>	٨	575.00	10.00		
130	3-3-23	POSSESSION OF ALCOHOL BY MINOR	\	٨	850.00	10.00		
131	3-3-23	SALE OF ALCOHOLIC BEVERAGES TO MINOR	Υ	>	500.00	10.00		>
132	3-3-23	1ST ALCOHOL TO MINOR-FURNISH/PUR./POSSES	٨	٨	500.00	10.00		
476	3-3-23	2ND ALCOHOL TO MINOR-FURNISH/PUR./POSSES	>	>	850.00	10.00		
133	3-3-23A1	FURNISH/SELL ALCOHOL TO PERSON UNDER 21	>	>	200.00	10.00		>
134	3-3-23A2	ATTEMPT TO PURCHASE ALCOH. UNDER 21	>	>	450.00	10.00		
	3-3-23A2	POSSESS/PURCHASE OF ALCOH. UNDER 21	>	>	450.00	10.00		
1	3-3-23A2	POSSESS/PURCHASE OF ALCOH. UNDER 21, 2ND	⋆	>	850.00	10.00		
	3-3-23A3	MISREPRESENT AGE TO OBTAIN ALCOH.	>	>	±1			
137	3-3-23A5	MISREPRESENT ID TO OBTAIN ALCOH.	>	>,				
144	36-32-10	DRINKING UNDERAGE		>				
145	40-1-3	REQUIRE/PERMIT UNLAWFUL OPER. OF VEH			150.00	10.00	7	
146	40-1-3	PERMITTING UNLAWFUL OPERATION OF VEHICLE			175.00	10.00	>	
209	40-13-2.1	SIGNATURE ON CITATION REQUIRED			150.00	10.00		







CASS CONTRACTOR			SENSON COMPANY CONTRACTOR OF THE SENSON CONTRA		White Charles and Comments and	ASSESSMENTED DE REPORTED DE SENTENCIA	Section of the sectio	ACCOUNTS OF SAME AND ADDRESS OF SAME
NBR	CODE	VIOLATION DESCRIPTION	Send to DPS	Must	AMOUNT	PROC-FEE	FTA	BW
149	40-2-20	DRIVING WITHOUT A TAG			275.00	10.00	\	
488	40-2-20	TAG, NEW OWNER, NONE AFTER 30 DAYS			150.00	10.00	٨	
150	40-2-31				20.00	10.00		
153	40-2-41				140.00	10.00		
154	40-2-41	DISPLAY OF LICENSE PLATES			140.00	10.00		
157	40-2-5	TAGS: USE OF TAG TO CONCEAL IDENTITY			250.00	10.00	>	
159	40-2-6	TAGS: ALTERATION/IMPROPER PLATES			275.00	10.00	٨	\
160	40-2-6	ALTERATION OF TAG			175.00	10.00	>	
162	40-2-7	CONCEAL OR MISREPRESENT TAG		>	275.00	10.00	>	>
163	40-2-8	TAGS: OPERATING W/OUT PROPER TAG/DECAL			140.00	10.00	>	
164	40-2-8	TAGS: NEW RESIDENT HAS 30 DAYS TO REG.			150.00	10.00	Υ	
522	40-2-8	OPERAT VEHICLE W/EXPIRED REGISTRATION			150.00	10.00	٨	
166	40-2-8.1	TAGS: OPERATE VEH W/OUT VALID TAG/DEC			140.00	10.00	٨	
168	40-2-90B	NEW RESIDENT HAS 30 DAYS TO OBTAIN TAG			150.00	10.00	٨	
616	40-4-22	ALTERED VIN		Υ	250.00	10.00	>	>
619	40-4-4	VIN AFFIXED, SIZE, APPEARANCE, VISABILIT		Υ	250.00	10.00	\	
170	40-5-120	LICENSE: UNLAWFUL USE OF LICENSE	Т	Υ	456.00	10.00	٨	
493	40-5-120	LICENSE, LENDING TO ANOTHER	>	>	383.00	10.00	>	
171	40-5-121	DRIVING W/SUSPENDED LICENSE, 1ST OFFENS	>	٨	1000.00	10.00	>	>
475	40-5-121	DRIVING W/SUSPENDED LICENSE, 2ND OFFENS	>	٨	2500.00	10.00	>	>
484	40-5-121	DRIVING W/SUSPENDED LICENSE, 3RD OFFEN	>	>	2500.00	10.00	>	>
487	40-5-121	DRIVING W/SUSPENDED LICENSE, 4TH OFFENSE	Υ	٨	2500.00	10.00	>	>
172	40-5-122	PERMITTING AN UNLICENSED PERSON TO DRIVE			225.00	10.00		>
174	40-5-123	PERMITTING UNAUTHORIZED MINOR TO DRIVE		\	225.00	10.00	>	>
175	40-5-125	POSSESSION OF FRAUDULANT LICENSE	>	>	450.00	10.00	>	>
617	40-5-20	LICENSE REQUIRED	>	>	1000.00	10.00	>	
618	40-5-20 (A)	FAIL TO OBTAIN LIC 30 DAYS, NEW RES	>		250.00	10.00	>	
630	40-5-20C	POSSESSION OF MULTIPLE DRIVERS LIC	>		220.00	10.00		
632	40-5-22	PERMITTING UNLIC PERSON TO DRIVE			225.00	10.00		>
183	40-5-23	WRONG CLASS OF DRIVERS LICENSE			150.00	10.00		
184	40-5-24	OPERATING W/LEARNER'S PERMIT		>	175.00	10.00	>	
531	40-5-24(B)(I)	CLASS D VIOL -> 3 PASSANGERS NOT FAMILY			150.00	10.00		
186	40-5-29A	NO LICENSE ON PERSON			10.00			
187	40-5-29B	LICENSE TO BE EXAMINED ON DEMAND			75.00	10.00		
188	40-5-30	VIOLATION OF LICENSE RESTRICTIONS	>		175.00	10.00	>	
189	40-5-30C	LICENSE: VIOLATION OF LIC. RESTRICTIONS			175.00	10.00	>	
190	40-5-32	EXPIRED DRIVER'S LICENSE			135.00	10.00		





City of Oxfc ash Bond Listing State Codes - Exhibit A

LICENSE: 60 DAYS TO LICENSE: BODAYS TO LICENSE: DRIVING WH LICENSE: VIOLATION O LICENSE: VIOLATION LICENSE	CW	CODE	N DESCRIPTI	Send to DPS	Must Appear	AMOUNT	PROC-FEE	FTA	BW
C. RECHRES. INVALVALIMON WHILE HABILITAL VIOL. 10.00		40-5-33	LICENSE: 60 DAYS TO CHANGE NAME/ADDRESS			00.09	10.00		
C REMERIABLE TO SURFANDER LICENSE 200.00 10.00 Y Y Y INFORMER CONSENT REPUSAL PERMIT Y Y Y 400.00 10.00 Y Y Y Y Y WINDELED CONSENT REPUSAL PROAD Y Y Y 475.00 10.00 Y Y Y Y Y 475.00 10.00 Y Y Y Y Y Y 475.00 10.00 Y Y Y Y Y Y Y Y Y Y Y Y Y Y Y Y Y Y		40-5-58	LICENSE: DRIVING WHILE HABITUAL VIOL.	Υ	Ь	750.00	10.00	Υ	٨
UICREAR FULLES OF PERMIT Y Y Y 400.00 10.00 Y Y		40-5-61C	REFUSE TO SURRENDER LICENSE			200.00	10.00	Υ	
MINTEDE CONSENT REFUSAL		40-5-64	LICENSE: VIOLATION OF COND. OF PERMIT	٨	λ	400.00	10.00	٨	Y
UNIFORM RULES OF THE ROAD		40-5-67.1	IMPLIED CONSENT REFUSAL	Υ	Y			\	
MO INSURANCE		40-6-1	UNIFORM RULES OF THE ROAD		У			>	>
EXECUTING ANOTHER TO OPER, W/O INS. Y Y 425.00 10.00 Y Y Y Y Y A55.00 10.00 Y Y Y Y Y A55.00 10.00 Y Y Y Y A75.00 10.00 Y Y Y Y A75.00 10.00 Y Y Y Y A75.00 10.00 Y Y Y Y Y A75.00 10.00 Y Y Y Y Y Y Y Y Y		40-6-10	NO INSURANCE	λ	\	475.00	10.00	>	>
A4 NO PROOF OF INSURANCE Y Y 48.00 10.00 Y C FALSIFYING PROOF OF INSURANCE Y Y 475.00 10.00 Y Y 0 MOTORCYCLE. NO PROOF OF INSURANCE Y 7 150.00 Y Y 1 IMPROPER LEFT OR RIGHT TURN Y 150.00 10.00 Y Y 2 IMPROPER LANG CHANGEUSAGE Y 150.00 10.00 Y Y 3 IMPROPER LANE CHANGEUSAGE Y 150.00 10.00 Y Y 4 FAIL TO USE SIGNAL Y 150.00 10.00 Y Y 6 IMPROPER LANE CHARALEL TURN LANE Y 150.00 10.00 Y Y 5 IMPROPER SIGNAL Y Y 150.00 Y Y 6 IMPROPER USE OF CENTRAL TURN LANE Y Y 150.00 Y Y 8 SCHOOL BUSE EXCEENING AMPH Y Y Y Y Y		40-6-10(B)	PERMITTING ANOTHER TO OPER. W/O INS.	>	\	425.00	10.00	>	
C FALSIFYING PROOF OF INSURANCE Y Y 475.00 10.00 Y Y 0 MATORCYCLE. NO PROOF OF INSURANCE Y 150.00 10.00 Y Y 1 IMPROPER LETT OR RIGHT TURN Y 150.00 10.00 Y Y 2 IMPROPER LETT OR RIGHT TURN Y 150.00 10.00 Y Y 3 IMPROPER LETT OR RIGHT TURN Y 150.00 10.00 Y Y 4 FAIL TO USE SIGNAL Y 150.00 10.00 Y Y 4 FAIL TO USE SIGNAL Y 150.00 10.00 Y Y 5 IMPROPER LUSE OF CENTRAL TURN LAMB Y 150.00 10.00 Y Y 6 IMPROPER RIGHT ON TO STOP FOR CENTRAL TURN LAMB Y Y Y Y Y 8 FALL TO STOP FOR CENTRAL TURN LAMB Y Y Y Y Y 9 SCHOOL BUS EXCEEDING AN MEH Y Y Y Y <td></td> <td>40-6-10A4</td> <td>NO PROOF OF INSURANCE</td> <td>\</td> <td></td> <td>48.00</td> <td>10.00</td> <td>></td> <td></td>		40-6-10A4	NO PROOF OF INSURANCE	\		48.00	10.00	>	
MOTOR-CYCLE. NO PROOF OF INSURANCE Y 475.00 10.00 Y Y 1 IMPROPER LET OR RIGHT TURN Y 150.00 10.00 Y 2 IMPROPER LET OR RIGHT TURN Y 150.00 10.00 Y 3 IMPROPER LANE CHANGE/USAGE Y 150.00 10.00 Y 3 IMPROPER LANE CHANGE/USAGE Y 150.00 10.00 Y 4 IMPROPER STOPPING ON ROADWAY Y 150.00 10.00 Y 5 IMPROPER LANE CHANGE/USAGE Y 150.00 10.00 Y 6 IMPROPER LANE CHANGE/USAGE Y 150.00 10.00 Y 6 IMPROPER LANE CHANGE/USAGE Y 150.00 10.00 Y 6 IMPROPER LANE CHANGE/USAGE Y Y Y Y 8 FALL TO STOP FOR SCHIL BUS LOADING/UNLOAD Y Y Y Y 9 FALL TO STOP FOR SCHIL BUS LOADING/UNLOAD Y Y Y Y 1 <td></td> <td>40-6-10C</td> <td>FALSIFYING PROOF OF INSURANCE</td> <td>></td> <td>></td> <td>475.00</td> <td>10.00</td> <td>></td> <td>></td>		40-6-10C	FALSIFYING PROOF OF INSURANCE	>	>	475.00	10.00	>	>
0 IMPROPER LEFT OR RIGHT TURN Y 150.00 10.00 Y 1 IMPROPER LEFT OR RIGHT TURN Y 150.00 10.00 Y 2 IMPROPER STARTING OF PARKED VEHICLE Y 150.00 10.00 Y 3.C IMPROPER STOPPING ON ROADWAY Y 150.00 10.00 Y 4 FAIL TO USE SIGNAL Y 150.00 10.00 Y 6 IMPROPER STOPPING ON ROADWAY Y 150.00 10.00 Y 6 IMPROPER USE OF CERITRAT TURN LANE Y 175.00 10.00 Y 7 NOISE VIOLATION (LOUD MUSIC FR. VEHICLE) Y Y 175.00 10.00 Y 8 CHOLOL BUS EXCEEDING 40 MPH Y Y Y Y Y Y 9 SCHOOL BUS EXCEEDING 40 MPH Y Y Y Y Y 1 SPEEDING 5-19 OVER Y Y Y Y Y 1 SPEEDING 5-19 OVER Y Y <t< td=""><td></td><td>40-6-11</td><td>MOTORCYCLE: NO PROOF OF INSURANCE</td><td>></td><td></td><td>475.00</td><td>10.00</td><td>></td><td>></td></t<>		40-6-11	MOTORCYCLE: NO PROOF OF INSURANCE	>		475.00	10.00	>	>
1 IMPROPER U-TURN γ 150.00 10.00 γ 2 IMPROPER U-TURN γ 150.00 10.00 γ 3C IMPROPER STARTING OF PARKED VEHICLE γ 150.00 10.00 γ 4 FAIL TO USE SIGNAL γ 150.00 10.00 γ 6 IMPROPER STOPPING ON PADMAY γ 150.00 10.00 γ 6 IMPROPER STOPPING ON PADMAY γ 150.00 10.00 γ 6 IMPROPER USE OF CENTRAL TURN LANE γ γ γ γ γ 6 IMPROPER USE OF CENTRAL TURN LANE γ γ γ γ γ 8 SCHOOL BUS EXCEEDING 40 MPH γ γ γ γ γ γ 9 FAIL TO STOP FOR SCHIL BUS LOADING/UNLOAD γ γ γ γ γ γ 1 SPEEDING SCHOOL BUS SCHIL BUS LOADING/UNLOAD γ γ γ γ γ γ γ γ γ γ		40-6-120	IMPROPER LEFT OR RIGHT TURN	>		150.00	10.00	>	
2 IMPROPER STARTING OF PARKED VEHICLE Y 150.00 10.00 Y 3.5 IMPROPER LANE CHANGEUSAGE Y 150.00 10.00 Y 3.5 IMPROPER LANE CHANGEUSAGE Y 150.00 Y Y 4.6 IMPROPER STOPPING ON ROADWAY Y 150.00 Y Y 5. IMPROPER USE OF CENTRAL TURN LANE Y 150.00 Y Y 6. IMPROPER USE OF CENTRAL TURN LANE Y Y 175.00 10.00 Y 7. NOISE VIOLATION (LOUD MUSIC FR. VEHICLE) Y Y Y Y Y 8. FAIL TO STOP FOR SCHE WIS GURD AG MPH Y Y Y Y Y Y 9. FAIL TO STOP FOR SCHE WIS LANGUAGE Y <t< td=""><td></td><td>40-6-121</td><td>IMPROPER U-TURN</td><td>\</td><td></td><td>150.00</td><td>10.00</td><td>></td><td></td></t<>		40-6-121	IMPROPER U-TURN	\		150.00	10.00	>	
33 MPROPER LANE CHANGE/USAGE Y 150.00 10.00 Y 34 FALLO USE SIGNAL Y 150.00 10.00 Y 44 FALL TO USE SIGNAL Y 150.00 Y Y A MAROPER STOPPING ON ROADWAY Y 155.00 10.00 Y Y B NOISE VIOLATION (LOUD MUSIC FR. VEHICLE) Y Y 175.00 10.00 Y Y D OPERATING VEHICLE WI, SUSP REGISTRATION Y		40-6-122	IMPROPER STARTING OF PARKED VEHICLE	>		150.00	10.00	>	
3C IMPROPER STOPPING ON ROADWAY Y 150.00 10.00 Y 4 FAIL TO USE SIGNAL Y 150.00 10.00 Y 6 IMPROPER USE OF CENTRAL TURN LANE Y 125.00 10.00 Y 8 IMPROPER USE OF CENTRAL TURN LLAND Y Y 1000.00 Y Y 9 SCHOOL BUS EXCEEDING 40 MPH Y Y Y Y Y 10 FAIL TO STOP FOR SCHL BUS LOADING/UNLOAD Y Y Y Y Y 1 SPEEDING 0-19 OVER Y Y Y Y Y Y 1 SPEEDING 10-19 OVER Y Y Y Y Y Y Y 1 SPEEDING 30-30 OVER Y		40-6-123	IMPROPER LANE CHANGE/USAGE	λ		150.00	10.00	\	
4 FAIL TO USE SIGNAL Y 150.00 TO Y 6 IMPROPER LUSE OF CENTRAL TURN LANE Y 175.00 10.00 Y NOISE VIOLATION (LOUD MUSIC FR. VEHICLE) Y Y 100.00 10.00 Y 8 SCHOOL BUS EXCEEDING 40 MPH Y Y Y Y Y 9 TOO FAST FOR CONDITIONS Y Y Y Y Y Y 1 SPEEDING 20-29 OVER Y <td< td=""><td></td><td>40-6-123C</td><td></td><td>Υ</td><td></td><td>150.00</td><td>10.00</td><td>٨</td><td></td></td<>		40-6-123C		Υ		150.00	10.00	٨	
6 IMPROPER USE OF CENTRAL TURN LANE Y 125.00 10.00 Y NOISE VIOLATION (LOUD MUSIC FR. VEHICLE) Y Y 1000.00 Y Y SCHOOL BUS EXCEEDING 40 MPH Y Y Y Y Y Y 1 SCHOOL BUS EXCEEDING 40 MPH Y Y Y Y Y Y 1 SCHOOL BUS EXCEEDING 40 MPH Y Y Y Y Y Y 1 TOO FAST FOR CONDITIONS Y Y Y Y Y Y 1 SPEEDING 20-30 OVER Y Y Y Y Y Y 1 SPEEDING 30-90 OVER Y Y X Y Y Y 4 IMPEDING THE FREE FLOW OF TRAFFIC Y X X Y Y Y 5 FAILURE TO OBEY TRAFFICE Y X X X Y X 6 FAILURE TO OBEY TRAFFICE CONTROL DEVICE Y X X <t< td=""><td></td><td>40-6-124</td><td>FAIL TO USE SIGNAL</td><td>λ</td><td></td><td>150.00</td><td>10.00</td><td>٨</td><td></td></t<>		40-6-124	FAIL TO USE SIGNAL	λ		150.00	10.00	٨	
NOISE VIOLATION (LOUD MUSIC FR. VEHICLE) Y Y 175.00 10.00 Y Y 0 PERATING VEHCLE WI SUSP REGISTRATION Y		40-6-126	IMPROPER USE OF CENTRAL TURN LANE	λ		125.00	10.00	٨	
OPERATING VEHCLE W/ SUSP REGISTRATION γ		40-6-14	NOISE VIOLATION (LOUD MUSIC FR. VEHICLE)	Υ		175.00	10.00		
0 SCHOOL BUS EXCEEDING 40 MPH Y X Y X Y X Y X Y X Y X		40-6-15	OPERATING VEHCLE W/ SUSP REGISTRATION	>	Υ	1000.00	10.00	\	>
33 FAIL TO STOP FOR SCHL BUS LOADING/UNLOAD Y 560.00 10.00 Y Y 10 TOO FAST FOR CONDITIONS Y 175.00 10.00 Y Y 1 SPEEDING 0-19 OVER Y 175.00 10.00 Y Y 1 SPEEDING 30-80 OVER Y 475.00 10.00 Y Y 4 IMPEDING THE FREE FLOW OF TRAFFIC Y 475.00 10.00 Y Y 5 RACING ON HIGHWAYS OR STREETS Y 745.00 10.00 Y Y 8 SPEEDING IN CONSTRUCTION SITE Y 225.00 10.00 Y Y 8 FAILURE TO OBEY TRAFFICE CONTROL DEVICE Y 325.00 10.00 Y Y 9 IMPROPER PARKING Y 150.00 10.00 Y Y 1 ILLEGAL PARKING Y 150.00 10.00 Y Y 2 IMPROPER STOPPING IN ROADWAY 150.00 10.00 Y Y		40-6-160	SCHOOL BUS EXCEEDING 40 MPH	٨	٨			Υ	>
D TOO FAST FOR CONDITIONS γ 175.00 γ 175.00 γ	Г	40-6-163	FAIL TO STOP FOR SCHL BUS LOADING/UNLOAD	٨		200.00	10.00	Υ	\
1 SPEEDING 0-19 OVER Y 175.00 Y Y 1 SPEEDING 20-29 OVER Y 225.00 10.00 Y Y 1 SPEEDING 30-90 OVER Y 475.00 10.00 Y Y Y 4 IMPEDING THE FREE FLOW OF TRAFFIC Y 745.00 10.00 Y Y Y 8 RACING ON HIGHWAYS OR STREETS Y 745.00 10.00 Y		40-6-180	TOO FAST FOR CONDITIONS			175.00	10.00	٨	
1 SPEEDING 20-29 OVER Y A75.00 10.00 Y Y 1 SPEEDING 30-90 OVER Y 475.00 10.00 Y Y 4 IMPEDING THE FREE FLOW OF TRAFFIC Y 16.00 Y Y 5 RACING ON HIGHWAYS OR STREETS Y 745.00 10.00 Y Y 8 SPEEDING IN CONSTRUCTION SITE Y 745.00 10.00 Y Y 8 FAILURE TO OBEY POLICE/PEACE OFFICER Y 325.00 10.00 Y Y 8 FAILURE TO OBEY TRAFFICE CONTROL DEVICE Y 150.00 10.00 Y Y 9 IMPROPER PARKING Y 150.00 10.00 Y Y 1 ILLEGAL PARKING Y 150.00 10.00 Y Y 3 STOPPING, STANDING OR PARKING PROHIBITED Y 150.00 10.00 Y 3 VIOLATION OF HANDICAPPED PARKING Y 150.00 10.00 Y 4 <td< td=""><td></td><td>40-6-181</td><td>SPEEDING 0-19 OVER</td><td>Υ</td><td></td><td>175.00</td><td>10.00</td><td>></td><td></td></td<>		40-6-181	SPEEDING 0-19 OVER	Υ		175.00	10.00	>	
1 SPEEDING 30-90 OVER Υ 475.00 10.00 Y Y 4 IMPEDING THE FREE FLOW OF TRAFFIC Υ 150.00 10.00 Y Y 8 RACING ON HIGHWAYS OR STREETS Υ 745.00 10.00 Y Y 8 SPEEDING IN CONSTRUCTION SITE Υ 225.00 10.00 Y Y 8 FAILURE TO OBEY POLICE/PEACE OFFICER Υ 325.00 10.00 Y Y 9 FAILURE TO OBEY POLICE/PEACE OFFICER Y 175.00 10.00 Y Y 1 FAILURE TO OBEY TRAFFICE CONTROL DEVICE Y 150.00 Y Y 2 IMPROPER PARKING Y 150.00 10.00 Y Y 3 IMPROPER STOPPING IN ROADWAY Y 150.00 10.00 Y Y 3 IMPROPER STOPPING, STANDING OR PARKING Y 150.00 10.00 Y Y 3 VIOLATION OF HANDICAPPED PARKING Y 150.00 10.00 Y		40-6-181	SPEEDING 20-29 OVER	>		225.00	10.00	>	>
4 IMPEDING THE FREE FLOW OF TRAFFIC Υ 150.00 10.00 Υ S RACING ON HIGHWAYS OR STREETS Υ 745.00 10.00 Υ Y		40-6-181	SPEEDING 30-90 OVER	\		475.00	10.00	>	>
BACING ON HIGHWAYS OR STREETS Y 745.00 TO.00 Y Y B SPEEDING IN CONSTRUCTION SITE Y 225.00 10.00 Y Y RUINING RED LIGHT Y 325.00 10.00 Y Y Y Y RUINING RED LIGHT Y 175.00 10.00 Y <td< td=""><td></td><td>40-6-184</td><td>IMPEDING THE FREE FLOW OF TRAFFIC</td><td>></td><td></td><td>150.00</td><td>10.00</td><td>></td><td></td></td<>		40-6-184	IMPEDING THE FREE FLOW OF TRAFFIC	>		150.00	10.00	>	
8 SPEEDING IN CONSTRUCTION SITE Y 225.00 10.00 Y FAIL URE TO OBEY POLICE/PEACE OFFICER Y 325.00 10.00 Y Y RUNNING RED LIGHT Y 175.00 Y Y Y Y SAIL URE TO OBEY TRAFFICE CONTROL DEVICE Y 150.00 Y Y Y IMPROPER PARKING 150.00 10.00 Y 150.00 Y Y S ILLEGAL PARKING 150.00 10.00 Y Y Y Y B STOPPING, STANDING OR PARKING PROHIBITED 150.00 10.00 Y Y S VIOLATION OF HANDICAPPED PARKING Y 150.00 Y Y		40-6-186	RACING ON HIGHWAYS OR STREETS	>		745.00	10.00	>	>
FAILURE TO OBEY POLICE/PEACE OFFICER Y 325.00 10.00 Y Y RUNNING RED LIGHT Y 175.00 10.00 Y Y D IMPROPER TRAFFICE CONTROL DEVICE Y 150.00 10.00 Y D IMPROPER PARKING 150.00 10.00 Y N B IMPROPER STOPPING IN ROADWAY 150.00 10.00 Y N B STOPPING, STANDING OR PARKING PROHIBITED 150.00 10.00 Y N B VIOLATION OF HANDICAPPED PARKING Y 150.00 Y Y		40-6-188	SPEEDING IN CONSTRUCTION SITE	>		225.00	10.00	>	
RUNNING RED LIGHT Y 175.00 Y FAILURE TO OBEY TRAFFICE CONTROL DEVICE Y 150.00 Y IMPROPER PARKING 150.00 10.00 Y ILLEGAL PARKING 150.00 10.00 Y IMPROPER STOPPING IN ROADWAY 150.00 10.00 Y STOPPING, STANDING OR PARKING PROHIBITED 150.00 10.00 Y SYIOLATION OF HANDICAPPED PARKING Y 10.00 Y FAILURE TO OBEY FLASHING SIGNALS Y 150.00 Y	Ť	40-6-2	FAILURE TO OBEY POLICE/PEACE OFFICER	>		325.00	10.00	>	>
FAILURE TO OBEY TRAFFICE CONTROL DEVICE Y 150.00 Y P 1 IMPROPER PARKING 150.00 10.00 Y 150.00 10.00 Y 2 ILLEGAL PARKING 150.00 10.00 Y 150.00 Y N 3 STOPPING, STANDING OR PARKING PROHIBITED 150.00 10.00 Y N 5 VIOLATION OF HANDICAPPED PARKING Y 150.00 Y N FAILURE TO OBEY FLASHING SIGNALS Y 150.00 Y N	1	40-6-20		\		175.00	10.00	>	
D IMPROPER PARKING 150.00 10.00 10.00 10.00 10.00 Y B IMPROPER STOPPING IN ROADWAY 150.00 10.00 Y 150.00 10.00 Y B STOPPING, STANDING OR PARKING 10.00 Y 10.00 Y FAILURE TO OBEY FLASHING SIGNALS Y 150.00 Y	<u> </u>	40-6-20		\		150.00	10.00	>	
2 ILLEGAL PARKING 10.00 10.00 Y 3 IMPROPER STOPPING IN ROADWAY 150.00 10.00 Y 3 STOPPING, STANDING OR PARKING 10.00 Y 10.00 Y 5 VIOLATION OF HANDICAPPED PARKING Y 150.00 Y Y FAILURE TO OBEY FLASHING SIGNALS Y 150.00 Y Y	1	40-6-200	IMPROPER PARKING			150.00	10.00		
3 IMPROPER STOPPING IN ROADWAY 150.00 Y Y 3 STOPPING, STANDING OR PARKING 150.00 10.00 Y 5 VIOLATION OF HANDICAPPED PARKING Y 150.00 Y FAILURE TO OBEY FLASHING SIGNALS Y 150.00 Y	Ť	40-6-202	ILLEGAL PARKING			150.00	10.00		
3 STOPPING, STANDING OR PARKING ROHIBITED 150.00 10.00 Y 5 VIOLATION OF HANDICAPPED PARKING Y 150.00 Y Y FAILURE TO OBEY FLASHING SIGNALS Y 150.00 Y Y	Ť	40-6-203	_			150.00	10.00	>	
3 VIOLATION OF HANDICAPPED PARKING Y 200.00 Y FAILURE TO OBEY FLASHING SIGNALS Y 150.00 Y	Ť		STOPPING, STANDING OR PARKING PROHIBITED			150.00	10.00		
FAILURE TO OBEY FLASHING SIGNALS Y 150.00 Y	Ť		VIOLATION OF HANDICAPPED PARKING			200.00	10.00	>	
	Ť	40-6-23	FAILURE TO OBEY FLASHING SIGNALS	Υ		150.00	10.00	>	



City of Oxforcash Bond Listing State Codes - Exhibit A

New State State of the	TO STANDARD SHOOT BELLEVILLE SHOW SHOW SHOW SHOW SHOW			ORDER DESCRIPTION OF THE PERSON OF THE PERSO	And the COLOR Color Color Sandaran Color	** - TOTAL TOTAL COLUMN ASSESSMENT ASSESSMEN	of the Supplemental Control	Sheet and after an Albandaria and
CW	CODE	VIOLATION DESCRIPTION	Send	Must	AMOUNT	PROC-FEE	FTA	BW
YON			570.01	Appeal				
232	40-6-240	IMPROPER BACKING	>		150.00	10.00	>	
534	40-6-241	DRIVERS TO USE DUE CARE	٨		150.00	10.00		
610	40-6-241 (C)	HANDS FREE WIRELESS COMM 1ST	٨		50.00	10.00		
611	40-6-241 (C)	HANDS FREE WIRELESS COMM 2ND	>		100.00	10.00		
612	40-6-241 (C)	HANDS FREE WIRELESS COMM 3RD +	٨		150.00	10.00		
234	40-6-242B	PASSENGER INTERFERE W/ DRIVER	٨	λ	100.00	10.00	٨	>
235	40-6-243	OPENING DOORS TO MOVING TRAFFIC	٨		100.00	10.00		
238	40-6-247	FOLLOWING EMERG. VEH W/IN 200 FT	\		150.00	10.00	>	
239	40-6-248	DRIVING OVER A FIREHOSE	>		100.00	10.00		
638	40-6-248.1	FAILURE TO SECURE LOAD	٨	>	239.00	10.00		
240	40-6-249	LITTERING HIGHWAY			165.00	10.00		
241	40-6-25	DISPLAY OF UNAUTH. SIGNS/SIGNALS/MARKS			150.00	10.00		
242	40-6-250	USE OF EQUIPMENT PROHIBITED BY LAW	>		120.00	10.00	\	
243	40-6-251	LAYING DRAG OR RECKLESS CONDUCT W/AUTO	Υ	Υ	500.00	10.00	Υ	\
244	40-6-252	CRUISING AFTER BEING REQUESTED NOT TO, 1ST	Υ		00'06	10.00		
244	40-6-252	CRUISING AFTER BEING REQUESTED NOT TO, 2ND	٨		165.00	10.00		
244	40-6-252	CRUISING AFTER BEING REQUESTED NOT TO, 3RD	>		295.00	10.00		
245	40-6-253	OPEN CONTAINER VIOLATION	>		310.00	10.00	>	1:
246	40-6-254	FAILURE TO SECURE LOAD	>	Υ	151.00	10.00	>	
248	40-6-26	INTERFERE WITH TRAFFIC CONTROL DEVICES	>	>	200.00	10.00	>	>
249	40-6-26	TAMPERING W/TRAFFIC SIGNAL OR R.R. SIGN	>	>	350.00	10.00	>	>
250	40-6-26B	DRIVING ON HIGHWAY CLOSED TO PUBLIC	>		151.00	10.00	>	
469	40-6-270	FAIL TO STOP @ ACC! W/INJ, DAMAG , 1ST	>		750.00	10.00	>	>
470	40-6-270	FAIL TO STOP @ ACCI W/INJ, DAMAGES, 2ND	Υ		1075.00	10.00	>	>
471	40-6-270	FAIL TO STOP @ ACCI W/INJ, DAMAGES, 3RD	>		1500.00	10.00	>	>
252	40-6-271	STRIKING UNATTENDED VEHICLE	>		475.00	10.00	>	>
253	40-6-272	STRIKING FIXED OBJECT	>		450.00	10.00	>	>
537	40-6-273	DUTY TO REPORT ACCIDENT	>		200.00	10.00	>	>
255	40-6-275				100.00	10.00		
256	40-6-291	TRAFFIC LAWS APPLY TO BICYCLES ON ROAD			100.00	10.00		
266	40-6-31	FAILURE TO DIM HEADLIGHTS			150.00	10.00		
267	40-6-310	TRAFFIC LAWS APPLICABLE TO MOTORCYCLES			100.00	10.00		
620	40-6-315	NO HELMET (MOTORCYCLE)	٨		151.00	10.00		
282	40-6-315A	MOTORCYCLE: MUST WEAR HELMETS	>		151.00	10.00		
283	40-6-315B	MOTORCYCLE: MUST HAVE EYE PROTECTION	>		101.00	10.00		
284	40-6-315E	MOTORCYCLE: MUST WEAR SHOES	>		101.00	10.00		
285	40-6-350	TRAFFIC LAWS APPLICABLE TO MOPEDS			101.00	10.00	>	
286	40-6-351	LICENSE: MOPED OPERATORS NEED LICENSE			150.00	10.00	>	



City of Oxfo. ash Bond Listing State Codes - Exhibit A

			200					
NBR	СОВЕ	VIOLATION DESCRIPTION	Send to DPS	Must Appear	AMOUNT	PROC-FEE	FTA	BW
599	40-6-362	LOW SPEED VEHICLES ON HIGHWAY			100.00	10.00		
288	40-6-390	RECKLESS DRIVING	>	>	775.00	10.00	>	>
467	40-6-391	DUI - SECOND OFFENSE	>	>	1593.00	10.00	>	>
468	40-6-391	DUI - THIRD	>-	>	4497.00	10.00	>	>
604	40-6-391	DUI - FIRST	>-	>	1000.00	10.00	≻	>
290	40-6-391A1	DUI - ALCOHOL LESS SAFE	>	>	1000.00	10.00	>	>
291	40-6-391A2	DUI - DRUGS LESS SAFE	>-	>	1000.00	10.00	>	>
598	40-6-391A2	DUI-DRUGS LESS SAFE 2ND OFFENSE	>	⋆	1593.00	10.00	>	>
294	40-6-391A5	DUI - ALCOHOL 008 GM OR MORE,21 OR OVER	>	>-	1000.00	10.00	>	>
295	40-6-391A6	DUI - MARIJUANA OR CONTROLLED SUBSTANCE	>	>	1000.00	10.00	≻	≻
296	40-6-3911	DUI - COMMERCIAL VEH. 0.04 GM OR MORE	¥	>	1000.00	10.00	\	>
297	40-6-391K	DUI - UNDER AGE 21 .02% OR MORE	٨	Å	1059.00	10.00	>	⋆
298	40-6-391L	DUI - ENDANGERMENT OF CHILD UNDER AGE 14, 1ST	Υ	Y	815.00	10.00	Υ	Υ
298	40-6-391L	DUI - ENDANGERMENT OF CHILD UNDER AGE 14, 2ND	\	Υ	1541.00	10.00	Υ	Y
307	40-6-395	FLEEING/ATTEMPTING TO ELUDE POLICE 1ST	Υ	Т	1000:00	10.00	Y	Υ
307	40-6-395	FLEEING/ATTEMPTING TO ELUDE POLICE 2ND	٨	Т	3000.00	10.00	⋆	⋆
307	40-6-395	FLEEING/ATTEMPTING TO ELUDE POLICE 3RD	Ϋ́	٨	5478.00	10.00	≻	>
308	40-6-395C1	IMPERSONATING A POLICE OFFICER	У	λ	992.00	10.00	⋆	⋆
309	40-6-395C2	IMPERSONATE OFFICER TO CONTROL TRAFFIC	Υ	λ	975.00	10.00	Υ	Ϋ́
311	40-6-40	FAIL. TO MAINTAIN LN./WRONG SIDE OF ROAD	Y		151.00	10.00	⋆	
313	40-6-40D	IMPEDING FLOW BY DRIVING SIDE BY SIDE	Υ		200.00	10.00	>	
314	40-6-41	VEHICLE PASSING IN OPPOSITE DIRECTION	Υ		200.00	10.00	>	
315	40-6-42	IMPROPER PASSING ON LEFT	Y		151.00	10.00	>	
316	40-6-42.2	INCREASING SPEED WHILE BEING PASSED	>		141.00	10.00	>	
317	40-6-42B	SPEEDING UP WHEN BEING PASSED	Υ		141.00	10.00	>	
318	40-6-43	OVERTAKE AND PASS ON RIGHT	\		200.00	10.00	>	
319	40-6-43B	PASSING ON SHOULDER OF ROADWAY	>		151.00	10.00	>	
320	40-6-44	PASSING W/IN 200 FT. OF ONCOMING TRAFFIC	\		151.00	10.00	>	
321	40-6-45	DRIVING LEFT OF CENTER	Υ		250.00	10.00	>	
323	40-6-45A1	PASSING ON HILLCREST OR CURVE	Υ		200.00	10.00	>	
324	40-6-45A2	PASSING W/IN INTERSECTION	Υ		151.00	10.00	>	
327	40-6-46	PASSING IN NO-PASSING ZONE	Å		200.00	10.00	>	
329	40-6-47	ONE WAY ROADWAY OR ROTARY TRAFFIC	Y		151.00	10.00	Υ	
330	40-6-48	FAILURE TO MAINTAIN LANE	>		200.00	10.00	\	
331	40-6-49	FOLLOWING TOO CLOSELY	\		151.00	10.00	>	
340	40-6-70	FAIL TO YIELD ROW TO VEHICLE	>		200.00	10.00	7	
341	40-6-71	FAIL TO YIELD WHILE TURNING	>		151.00	10.00	>	

City of Oxfo sh Bond List State Codes - Exhibit A

2/16/2023	
COPY	では、大学のでは、 一般のでは、 一般のでは、 一般のできない。
Sting	

			The second secon	CONTRACTOR				
CW	CODE	VIOLATION DESCRIPTION	Send to DPS	Must	AMOUNT	PROC-FEE	FIA	BW
538	40-6-72B	FAILURE TO STOP AT STOP SIGN	>		200.00	10.00	>	
343	40-6-72C	FAIL TO YIELD RIGHT OF WAY AT YIELD SIGN	٨		200.00	10.00	>	
344	40-6-73	FAIL TO YIELD ROW TO VEHICLE	Υ		200.00	10.00	>	
345	40-6-74	FAILURE TO YIELD TO EMERGENCY VEHICLE	Υ		380.00	10.00	Υ	Υ
346	40-6-74B	UNSAFE OPER OF EMERGENCY VEHICLE	Υ	Υ	425.00	10.00	Υ	٨
347	40-6-75	FAIL TO YIELD TO CONSTRUCTION VEH/PERSON	٨	D	400.00	10.00	٨	\
348	40-6-76	FAIL TO YIELD TO FUNERAL PROCESSION	٨		150.00	10.00	\	
464	40-6-90	PEDES FAILURE TO OBEY TRAFFIC CONTROL DE			310.00	10.00	>	
351	40-6-91A	FAIL TO YEILD ROW AT CROSSWALK	Υ		217.00	10.00	>	
352	40-6-91B	PEDESTRIAN MUST NOT DART IN TRAFFIC			151.00	10.00		
	40-6-91D	PASSING A VEH. YIELDING TO PEDESTRIAN	γ		300.00	10.00	\	
	40-6-92	PED. MUST YIELD IF NOT AT CROSSWALK			151.00	10.00		
355	40-6-93	DRIVER MUST USE CARE TO AVOID PEDESTRIAN	\	Υ	150.00	10.00	٨	
356	40-6-94	FAIL TO YIELD TO BLIND PEDESTRIAN	\	Υ	400.00	10.00	Υ	\
357	40-6-95	PEDESTRIAN UNDER THE INFLUENCE (P.U.I.)		Υ	310.00	10.00	Υ	
	40-6-96	PED. MUST WALK ON SIDEWALK/SHOULDER			151.00	10.00		
	40-6-97	PED. MUST NOT SOLICIT RIDE/EMP/BUSINESS			100.00	10.00		
360	40-6-98	FAILURE TO OBEY SAFETY ZONE	\		150.00	10.00	>	
	40-6-99	PEDESTRIAN YIELD TO EMERGENCY VEHICLE			310.00	10.00		
	40-7-3	OFF ROAD VEHICLE ON PUBLIC ROAD			150.00	10.00	>	
363	40-7-4	OPERATING RESTRICTIONS FOR OFF-ROAD VEH.			151.00	10.00	>	
364	40-8-118	IGNITION INTERLOCK VIOLATIONS	>	\	325.00	10.00		
366	40-8-181	VISIBLE EMISSIONS FROM VEHICLE			100.00	10.00		
	40-8-20	LIGHTED HEADLIGHTS/OTHER LIGHTS REQUIRED			107.00	10.00		
	40-8-22				107.00	10.00		
	40-8-22D	HEADLIGHT COVERS PROHIBITED			107.00	10.00		
371	40-8-23	TAILLIGHTS/LENSES REQUIRED			136.00	10.00		
372	40-8-23D	TAG LIGHT REQUIRED			41.00	10.00		
374	40-8-25	NO BRAKE LIGHTS OR WORKING TURN SIGNALS			136.00	10.00	>	
603	40-8-26	NO OPERATING BRAKE LIGHTS/SIGNALS			136.00	10.00	>	
376	40-8-27	LIGHT/FLAG REQUIRED ON PROJECTING LOAD		>	200.00	10.00	>	
377	40-8-28D	FAILURE TO DIM LIGHTS WHEN PARKED			100.00	10.00		
378	40-8-29	AUXILIARY LIGHTS VIOLATION			128.00	10.00		
379	40-8-3	VEHICLE OR LOAD DRAGGING ON HIGHWAY		>	200.00	10.00	>	
380	40-8-30	LIGHT VIOLATION			100.00	10.00		
	40-8-31	FAIL TO DIM HEADLIGHTS			107.00	10.00	1	
386	40-8-50	BRAKES REQUIRED			150.00	10.00		





City of Oxfo. ___.sh Bond Listing State Codes - Exhibit A

CW	CODE	VIOLATION DESCRIPTION	Send to DPS	Must Appear	AMOUNT	PROC-FEE	FTA	BW
388	40-8-6	OPERATING VEHICLE W/ALTERD SUSPENSION			150.00	10.00		
389	40-8-7	DRIVING UNSAFE / DEFECTIVE EQUIPMENT			151.00	10.00		
390	40-8-70	HORNS OR WARNING DEVICES VIOLATION			100.00	10.00		
391	40-8-70A	NO HORN / IMPROPER USE OF HORN			100.00	10.00		
392	40-8-70B	ILLEGAL EQUIPMENT (SIREN,WHISTLE,BELL)			225.00	10.00	>	
393	40-8-71	IMPROPER EXHAUST SYSTEM			150.00	10.00		
394	40-8-72	REAR VIEW OBSTRUCTION			100.00	10.00		
395	40-8-73	VIEW OBSTRUCTED (WINDSHIELD/OTHER)	2		151.00	10.00		
396	40-8-73.1	LIGHT REDUCING MATL. AFFIXED TO WINDOWS			165.00	10.00		
397	40-8-73B	WIPER REQUIREMENTS			150.00	10.00		
398	40-8-74	DEFECTIVE TIRES			151.00	10.00		
400	40-8-76	SAFETY BELTS CHILD UNDER 8 - 1ST	>		20.00		>	
477	40-8-76	SAFETY BELTS UNDER 8-2ND	Υ		100.00		>	
622	40-8-76 (a)	SAFETY BELTS UNDER 8 - 3RD +	Υ		100.00		>	
401	40-8-76.1	SAFETY BELTS VIOLATION (ADULTS)	Y		15.00			
402	40-8-76.1E3	SEAT BELT VIOLATION (8 TO 18)	٨		25.00			
405	40-8-8	NO WORKING SPEEDOMETER			151.00	10.00		
406	40-8-9	FAILURE TO DISPLAY OWNER'S NAME			100.00	10.00		
407	40-8-90	OPERATING UNAUTH. VEHICLE W/BLUELIGHTS		Υ	115.00	10.00	٨	
408	40-8-92	UNAUTHORIZED VEH. WITH RED/AMBER LIGHTS		Υ	150.00	10.00	Y	
409	40-8-94	UNAUTH. USE OF SIREN/WHISTLES/BELLS		Υ	225.00	10.00	Υ	>
533	40-9-8	VEHICLE OPERATION DURING SUSPENSION	>	>	200.00	10.00	>	>
416	48-9-38	MOTOR CARRIER REGISTRATION CARD REQUIRED		>	200.00	10.00	>	





ELECTRIC SERVICE TARIFF BOOK

RESIDENTIAL SERVICE
COMMERCIAL NON-DEMAND SERVICE
COMMERCIAL DEMAND SERVICE4
COMMERCIAL MEDIUM DEMAND SERVICE5
MUNICIPAL SERVICE6
SECURITY LIGHT SERVICE7
RIDERS AND ADJUSTMENTS8
DISTRIBUTED GENERATION RIDER9

RESIDENTIAL SERVICE

PAGE	EFFECTIVE DATE	REVISION
1 of 1	Bills Rendered for the Month of September, 2016	20160811

AVAILABILITY:

Available in all areas served by the City of Oxford and subject to its service rules and regulations.

APPLICABILITY:

Applicable to domestic uses of the Customer in a separately-metered single-family or apartment dwelling unit.

TYPE OF SERVICE:

Single or three phase, 60 hertz, at a standard voltage. Three phase service is available only in those instances where the requesting customer fully reimburses the City for any additional costs incurred in providing the service.

MONTHLY RATE:

Customer Charge		\$15.00
First 500 kWh	@	10.720¢ per kWh
SUMMER – May through October Billing		
Next 500 kWh	@	. 13.930¢ per kWh
Over 1,000 kWh	@	15.350¢ per kWh
NON-SUMMER – November through April Billing		5 JA
Next 500 kWh	@	. 10.700¢ per kWh
Over 1,000 kWh	@	. 10.637¢ per kWh
		

Minimum Monthly Bill: Customer Charge ENVIRONMENTAL COMPLIANCE COST RECOVERY:

The amounts calculated at the above rate shall be subject to increases under the provisions of the effective Environmental Compliance Cost Recovery rider (ECCR).

POWER COST RECOVERY:

The amounts calculated at the above rate are subject to increase or decrease according to the Power Cost Adjustment (PCA) clause.

MULTIPLE SERVICE:

Where two or more dwelling units are served through a single meter, each applicable tier in the monthly rate schedule presented above shall be multiplied by the number of dwelling units served prior to calculating the charge.

COMMERCIAL NON-DEMAND SERVICE

PAGE	EFFECTIVE DATE	REVISION
1 of 1	Bills Rendered for the Month of September, 2016	20160811

AVAILABILITY:

Available in all areas served by the city of Oxford and subject to its service rules and regulations.

APPLICABILITY:

Applicable to non-residential uses where the average monthly metered energy is less than 3,000 kilowatt-hours.

TYPE OF SERVICE:

Single or three-phase, sixty (60) hertz, at a standard voltage, and supplied through a single meter.

MONTHLY RATE:

Customer Charge		\$20.00
SUMMER - May through October Billing		
First 3,000 kWh	@	19.00¢ per kWh
Over 3,000 kWh	@	18.00¢ per kWh
NON-SUMMER – November through April Billing		
First 3,000 kWh	@	17.00¢ per kWh
Over 3,000 kWh	@	15.47¢ per kWh

Minimum Monthly Bill: Customer Charge

ENVIRONMENTAL COMPLIANCE COST RECOVERY:

The amounts calculated at the above rate shall be subject to increases under the provisions of the effective Environmental Compliance Cost Recovery (ECCR) rider.

POWER COST RECOVERY:

COMMERCIAL DEMAND SERVICE

PAGE	EFFECTIVE DATE	REVISION
1 of 1	Bills Rendered for the Month of September, 2016	20160811

AVAILABILITY:

Available in all areas served by the City of Oxford and subject to its service rules and regulations.

APPLICABILITY:

Applicable to non-residential uses where the average monthly metered energy exceeds 3,000 kilowatt-hours and the average monthly demand does not exceed 25 kilowatts.

TYPE OF SERVICE:

Single or three-phase, sixty (60) hertz, at a standard voltage.

MONTHLY RATE:

Customer Charge		\$50.00
Demand Charge	@	\$5.50 per kW of Billing Demand
All consumption (kWh) not greater than 200 hours times the billing demand:		
First 3,000 kWh	@	12.50¢ per kWh
Next 7,000 kWh	@	12.00¢ per kWh
Over 10,000 kWh	@	11.50¢ per kWh
All consumption (kWh) in excess of 200 hours and not greater than 400 hours times the billing demand	@	7.65¢ per kWh
All consumption (kWh) in excess of 400 hours times the billing demand		
MINIMUM MONTHLY BILL: Customer Charge p	lus \$10.00 p	per kW of billing demand.

DETERMINATION OF BILLING DEMAND:

The billing demand shall be the highest measured 30-minute demand during the current month.

ENVIRONMENTAL COMPLIANCE COST RECOVERY:

The amounts calculated at the above rate shall be subject to increases under the provisions of the effective Environmental Compliance Cost Recovery (ECCR) rider.

POWER COST RECOVERY:

COMMERCIAL MEDIUM DEMAND SERVICE

<u>PAGE</u>	EFFECTIVE DATE	REVISION
1 of 1	Bills Rendered for the Month of September, 2016	20160811

AVAILABILITY:

Available in all areas served by the City of Oxford and subject to its service rules and regulations.

APPLICABILITY:

Applicable to non-residential uses where the average monthly metered energy exceeds 3,000 kilowatt-hours and the average monthly demand exceeds 25 kilowatts.

TYPE OF SERVICE:

Single or three-phase, sixty (60) hertz, at a standard voltage.

MONTHLY RATE:

Customer Charge		\$60.00
Demand Charge	@	\$7.00 per kW of Billing Demand
All consumption (kWh) not greater than 200 hours times the billing demand: First 10,000 kWh Over 10,000 kWh		
All consumption (kWh) in excess of 200 hours and not greater than 400 hours times the billing demand		7.00¢ per kWh
All consumption (kWh) in excess of 400 hours times the billing demand		•
MINIMUM MONTHLY BILL: Customer Charge pl	us \$10.00 per	kW of billing demand.

DETERMINATION OF BILLING DEMAND:

The billing demand shall be the highest measured 30-minute demand during the current month.

ENVIRONMENTAL COMPLIANCE COST RECOVERY:

The amounts calculated at the above rate shall be subject to increases under the provisions of the effective Environmental Compliance Cost Recovery (ECCR) rider.

POWER COST RECOVERY:

MUNICIPAL SERVICE

PAGE	EFFECTIVE DATE	REVISION
1 of 1	Bills Rendered for the Month of September, 2016	20141229

AVAILABILITY:

Available in all areas served by the City of Oxford and subject to its service rules and regulations.

APPLICABILITY:

Applicable to all aspects of the **government of the City of Oxford**, including, but not limited to, general government buildings and warehouses, recreation facilities, and all other City utility enterprise activities.

TYPE OF SERVICE:

Single or three phase, 60 hertz, at a standard voltage.

MONTHLY RATE:

Customer Charge	\$0.00
Energy Charge@	8.20¢ per kWh
Minimum Monthly Bill: Customer Charge	

ENVIRONMENTAL COMPLIANCE COST RECOVERY:

The amounts calculated at the above rate shall be subject to increases under the provisions of the effective Environmental Compliance Cost Recovery (ECCR) rider.

POWER COST RECOVERY:

SECURITY LIGHT SERVICE

PAGE	EFFECTIVE DATE	REVISION
1 of 1	Bills Rendered for the Month of September, 2016	20160811

AVAILABILITY:

Available in all areas served by the City of Oxford and subject to its service rules and regulations.

APPLICABILITY:

To unmetered dusk-to-dawn electric service used for illuminating public thoroughfares and private outdoor areas, including, but not limited to, highways, roadways, parking lots and yards.

TYPE OF SERVICE:

Service shall consist of a luminaire owned, installed, powered and maintained by the City. This schedule applies to ballast operated lamp fixtures of mercury vapor, high pressure sodium vapor or metal halide, on standard wood poles conforming to City's specifications. Service will be rendered only at locations that, in the opinion of the City, are readily accessible for maintenance.

The customer may be required to reimburse the City for the cost of any replacements or maintenance work which is required due to vandalism or accidental damages.

MONTHLY	RATE PER FIXTURE	:
	Tuno	

Lamp Wattage	<u>Type</u>	<u>Rate</u>
175	Mercury Vapor	\$9.23
400	Mercury Vapor	\$15.38
100	High Pressure Sodium Vapor	\$9.23
150	High Pressure Sodium Vapor	\$12.30
400	Metal Halide	\$24.60
1,000	Metal Halide	\$36.90

OTHER CHARGES:

Additional charges may apply in situations where the customer desires special lighting facilities such as underground wiring, non-standard poles, and/or LED lighting.

ENVIRONMENTAL COMPLIANCE COST RECOVERY:

Does not apply.

POWER COST RECOVERY:

Does not apply.

RIDERS AND ADJUSTMENTS

PAGE	EFFECTIVE DATE	REVISION
1 of 1	Immediately	20160811

POWER COST RECOVERY:

The monthly power cost adjustment (PCA) in cents per kWh shall represent the difference between total electric department costs (including wholesale power, distribution system operation & maintenance, administrative charges and transfers to the general fund of the City) and total electric department revenues (including sales of electricity and other operating receipts) divided by the total kilowatt-hours sold to customer served under tariff subject to Power Cost Recovery. The monthly adjustment may be levelized to reduce the amount of variance.

Applicable Tariffs: All electric rates unless those agreed upon under separate agreement.

ENVIRONMENTAL COMPLIANCE COST RECOVERY (ECCR):

The monthly environmental compliance cost recovery adjustment in cents per kWh shall be added to all metered bills for service. The ECCR shall represent an amount no higher than that which may be calculated using the economic compliance cost reporting issued from time to time by the City of Oxford's principal electricity supplier, MEAG Power. ECCR changes will normally occur annually with changes becoming effective with the first day of a new fiscal year (July 1).

Applicable Tariffs: All electric rates unless those agreed upon under separate agreement.

DISTRIBUTED GENERATION RIDER

PAGE	EFFECTIVE DATE	REVISION
1 of 2	Bills Rendered for the Month of May, 2020	20200428

AVAILABILITY:

Applicable to Customers in all areas served by the City of Oxford (the City) and subject to its service rules, regulations, terms, policies and procedures, as amended from time to time, which are incorporated herein by this reference, and desiring to a distributed generation facility. Customer account(s) must be in good standing.

A distributed generation facility must:

- 1. Be owned (or leased) and operated by an existing Customer for production of electric energy, and
- 2. Be connected to and/or operate in parallel with the City's distribution facilities, and
- 3. Be intended primarily to offset part or all of the Customer's generator's requirement for electricity, and
- 4. Have peak generating capacity of not more than 10 kW for residential applications and not more than 125% of actual or expected maximum annual peak demand of the premise for commercial applications.
- 5. Be installed on the customer side of the meter

MONTHLY METERING COST:

Bi-Directional Metering Charge	\$0.00 per month
Single Directional	
Single-Phase	\$0.00 per month
Poly-phase	\$0.00 per month

The City Electric Department will install single directional metering or bi-directional metering depending on the Customer's method of installation. All installed costs for metering and associated equipment will be paid by the Customer at the time service is initiated under this policy.

Bi-directional metering is defined as measuring the amount of electricity supplied by the City and the amount fed back to the City by the Customer's distributed generation facility during the billing period using the same meter. Bi-directional metering shall be used where distributed generation facilities are connected to the City on the Customer's side of the Customer's meter.

Single directional metering shall be defined as measuring electricity produced or consumed during the billing period, in accordance with normal metering practices. Single directional metering shall be used where distributed generation facilities are connected to the City's distribution system on the City's side of the Customer's meter.

MONTHLY CAPACITY COST:

The City requires each Customer with a distributed generation facility to pay the monthly Stand-By Capacity charges based on the installed Nameplate Capacity Rating (in kW) of the Customer's system.

Stand-by Capacity Charge

Residential	
Commercial Non Demand	\$12.86 per kW
Demand Rates	\$20.00 per kW

DISTRIBUTED GENERATION RIDER (Continued)

PAGE	EFFECTIVE DATE	REVISION
2 of 2	Bills Rendered for the Month of May, 2020	20200428

PAYMENT FOR ENERGY:

Bi-directional metering

- 1. When electricity supplied by the City exceeds electricity generated by the Customer's distributed generation, the electricity shall be billed by the City in accordance with the applicable tariff(s).
- 2. When electricity generated by the Customer's distributed generation system exceeds electricity supplied by the City, the Customer shall be billed for the customer charges as described in the standard rate for that billing period and credited for excess kWh generated during the billing period at the City's avoided energy cost.

Single directional metering

- 1. For kWh's generated by Customer's distributed generation facility, Customer shall be compensated at the City's avoided cost of energy (kWh) as determined by the City. The City will only compensate Customer for avoided energy kWh's as determined by metered energy delivered to the City's distribution system.
- 2. The Customer's net bill will be calculated using the City calculation for avoided energy cost (as described below) credited to the Customer, netted against the billing period charges for the Customer's regular service (according to the applicable tariff) based on actual metered energy.

Avoided Energy Cost

Payments by the City to the Customer for the billing period metered avoided energy kWh's will be computed by the City in its sole discretion based on the average monthly wholesale market price as determined by the Municipal Electric Authority of Georgia (MEAG Power), the City's Wholesale Energy provider.

In the event Customer develops a credit balance during a billing period, the amount will remain as a credit on the Customer's account. Credit balances remaining at the end of the City's fiscal year will be cleared by the issuance of a check for the credit balance to Customer. Any other clearance of account credit balances will be at the City's discretion.

SAFETY, POWER QUALITY, AND INTERCONNECTION REQUIREMENTS:

The Customer shall be responsible for ensuring a safe and reliable interconnection with the City and all costs incurred therein. The City has available, upon request, the following documents that must be completed and approved in their entirety prior to interconnection by the Customer to the City's distribution system:

- 1. Application for Interconnection of Distributed Generation Facility
- 2. Interconnection Agreement
- 3. Electrical Power Exchange Agreement

The provisions in all documents outlined above are incorporated into this Tariff in their entirety. For the avoidance of doubt, Customer shall be deemed to have agreed to such provisions by applying for service under this Tariff.

The City will only be required to purchase energy from eligible distributed generation facilities on a first-come, first-served basis until the cumulative generating capacity of all renewable energy sources from all Customers equals the percentage of the City's annual peak demand in the previous year as set forth in O.C.G.A. § 46-3-56(a). Additional energy may be purchased by the City at its sole discretion at a cost agreed to by it and the Customer provider. The City shall at no time be required to purchase energy from Customers in excess of amounts required by the DG Act.

The City reserves the right to separate the Customer generator's equipment from City lines and facilities when, in the City's judgment, the continued parallel operation is unsafe or may cause damage to persons or property. Upon such separation, the City shall promptly notify the Customer generator so that any unsafe condition can be corrected.

CITY OF OXFORD

RESOLUTION

TO ADOPT A DISTRIBUTED GENERATION – RENEWABLE ENERGY TARIFF FOR THE CITY OF OXFORD ELECTRIC SYSTEM.

WHEREAS, City Council is responsible for setting the rates for the City of Oxford electric system and;

WHEREAS, after due consideration City Council has determined that a new tariff needs to be adopted for renewable energy to regulate and permit customers to connect distributed generation facilities to the city electric system and;

WHEREAS, the Electric Cities of Georgia has assisted in developing a tariff for renewable energy.

NOW THEREFORE, BE IT RESOLVED BY THE MAYOR AND COUNCIL OF THE CITY OF OXFORD,

That the "Distributed Generation – Renewable Energy Tariff (Revision 1)" be adopted by the City of Oxford electric system effective with bills rendered for the month of January, 2015.

ADOPTED THIS MONDAY, DECEMBER 1, 2014.

BY:

Jerry D. Roseberry, Mayor

ATTEST:

Lauran S. Willis, City Clerk

DISTRIBUTED GENERATION - RENEWABLE ENERGY TARIFF

E DATE REV	TSION
Month of January, Re	v. 1
5	
e	

APPLICABILITY:

Applicable to customers in all areas served by the City of Oxford and subject to its service rules, regulations, terms, policies and procedures, as amended from time to time, which are incorporated herein by this reference, and desiring to sell electrical energy to the City produced by a distributed generation facility, which must be eligible for participation subject to the terms and provisions of The Georgia Cogeneration and Distributed Generation Act of 2001 or successor legislation (the "DG Act").

A distributed generation facility must:

- 1. Be owned (or leased) and operated by an existing Customer for production of electric energy, and
- 2. Be located on the Customer's premises, and
- 3. Be connected to and operate in parallel with the City's distribution facilities, and
- 4. Be intended primarily to offset part or all of the Customer's generator's requirement for electricity, and
- 5. Have peak generating capacity of not more than 10 kW for residential applications and not more than 100 kW for commercial applications
- 6. Use solar photovoltaic system, wind, fuel cell, or hydro generation

MONTHLY METERING COST:

Bi-Directional Metering Charge

\$2.50 per month removed eff. May 2020 bills

Single Directional

Single-Phase

\$4.50 per month

Poly-Phase

\$11.00 per month

The City Electric Department will install single directional metering or bi-directional metering depending on the customer's method of installation. All installed costs for metering and associated equipment will be paid by the customer at the time service is initiated under this policy.

Bi-directional metering is defined as measuring the amount of electricity supplied by the City and the amount fed back to the City by the customer's distributed generation facility during the billing period using the same meter. Bi-directional metering shall be used where distributed generation facilities are connected to the City on the customer's side of the customer's meter.

Single directional metering shall be defined as measuring electricity produced or consumed during the billing period, in accordance with normal metering practices. Single directional metering shall be used where distributed generation facilities are connected to the City's distribution system on the City's side of the customer's meter.

MONTHLY CAPACITY COSTS:

The City requires each Customer with a distributed generation facility to pay for monthly Stand-By Capacity charges based on the Nameplate Capacity Rating in kW of the Customer's system.

Stand-By Capacity Charge

\$2.00 per kW-month

PAYMENT FOR ENERGY:

Bi-directional metering

- 1. When billing period kWh's supplied by the City exceeds kWh's generated by the Customer's distributed generation, the electricity shall be billed by the City in accordance with the applicable tariff(s).
- 2. When billing period kWh's generated by the Customer's distributed generation system exceeds kWh's supplied by the City, the Customer shall be billed for appropriate Customer charges for that billing period, and **credited** for any excess kWh's generated during the billing period.

Single directional metering

- 1. When billing period kWh's are generated by the Customer's distributed generation facility, the Customer shall be compensated for these kWh's based on avoided energy costs as determined by the City. The City will only compensate the Customer for avoided energy kWh's as determined by metered energy delivered to the City's distribution system.
- 2. The billing period Customer's net bill will be calculated using the City calculation for avoided energy compensation (as described above) credited to the Customer, netted against the billing period charges for the Customer's regular service (according to the applicable tariff) based on actual metered energy.

Avoided Energy Compensation

Payments by the City to the Customer for the billing period metered avoided energy kWh's will be computed by the City in its sole discretion based on the average wholesale market price as determined by the Municipal Electric Authority of Georgia (MEAG Power), the City's Wholesale Energy provider.

In the event the customer develops a credit balance during a billing period, the account will be cleared by the issuance of a check for the credit balance to the customer.

SAFETY, POWER QUALITY, AND INTERCONNECTION REQUIREMENTS:

The customer shall be responsible for ensuring a safe and reliable interconnection with the City and all costs incurred therein. The City has available, upon request, the following documents that must be completed and approved in their entirety prior to interconnection by the customer to the City's distribution system:

- 1. Application for Interconnection of Distributed Generation Facility
- 2. Interconnection Agreement
- 3. Electrical Power Exchange Agreement

The provisions of which documents are incorporated into this Tariff in their entirety. For the avoidance of doubt, Customer shall be deemed to have agreed to such provisions by applying for service under this Tariff.

City of Oxford page 3

The City will only be required to purchase energy from eligible distributed generation facilities on a first-come, first-served basis until the cumulative generating capacity of all renewable energy sources from all Customers equals the percentage of the City's annual peak demand in the previous year as set forth in O.C.G.A. § 46-3-56(a). Additional energy may be purchased by the City in its sole discretion at a cost agreed to by it and the Customer provider. The City shall at no time be required to purchase energy from Customers in excess of amounts required by the DG Act.

The City reserves the right to separate the Customer generator's equipment from City lines and facilities when, in the City's judgment, the continued parallel operation is unsafe or may cause damage to persons or property. Upon such separation, the City shall promptly notify the Customer generator so that any unsafe condition can be corrected.

CITY OF OXFORD

RESOLUTION

TO ADOPT NEW WATER CONNECTION AND TAP FEES

WHEREAS, the City of Oxford, Georgia, charges water connection and tap fees as part of its water distribution system; and;

WHEREAS, in the interest of uniformity, the city keeps its charges the same as the Newton County Water and Sewerage Authority and the Newton County Water and Sewerage Authority did amend its water connection and tap fees effective May 1, 2013.

NOW THEREFORE, BE IT RESOLVED BY THE MAYOR AND COUNCIL OF THE CITY OF OXFORD,

That the water connection and tap fees be amended from the existing charges to the new charges shown below effective June 1, 2013.

Туре	Current fees	Effective June 1, 2013
3/4" meter set		
Connection Fee	\$1,980	\$2,585
Tap Fee	\$375	\$366
Total Fee	\$2,355	\$2,951
3/4" Tap		THE OWN AND A SECOND CONTRACT OF
Connection Fee	\$1,980	Same as ¾" meter set
Tap Fee	\$750	
Total Fee	\$2,730	
1" Tap		
Connection Fee	\$2,105	\$2,585
Tap Fee	\$805	\$497

Total Fee	\$2,910	\$3,082
2" Tap - short		
Connection Fee	\$2,580	\$2,585
Tap Fee	\$1,165	\$636
Total Fee	\$3,745	\$3,221
2" Tap - long		
Connection Fee	\$2,580	Same as 2" tap short
Tap Fee	\$2,290	
Total Fee	\$4,870	\$0

ADOPTED THIS MONDAY, JUNE 17, 2013.

BY:

erry D. Roseberry, Mayor

ATTEST:

1...14

Lauran S. Willis, City Clerk

CITY OF OXFORD WATER & SEWERAGE AUTHORITY CONNECTION FEE SUMMARY FOR WATER METERS 3 TO 10 INCHES

WATER METER SIZE	CONNECTION FEE	INSTALLATION RESPONSIBILITY
3-INCH	\$31,680.00	BY DEVELOPER
4-INCH	\$49,500.00	BY DEVELOPER
6-INCH	\$99,000.00	BY DEVELOPER
8-INCH	\$158,400.00	BY DEVELOPER
10-INCH	\$253,440.00	BY DEVELOPER

The water connection fee is calculated based on the demand for water system facilities generated by an equivalent dwelling unit, or EDU. Since the EDU uses a 5/8-inch water meter, the connection fee can be determined for the lager meters covered under this schedule by the size of the meter. Water connection fees are calculated by applying a design capacity increase ratio to the 5/8" meter connection fee of \$1,980.00. The design capacity increase ratios are taken from the American Water Works Association's latest M1 manual. The connection fee schedule above is calculated by converting the full proportionate share water connection fee per EDU, which is \$1980.00, to the full proportionate share water connection fee per meter size.

The meter flow equivalency ratios used to convert water connection fee per EDU to various meter sizes comes from AWWA Manual M1:

WATER METER SIZE	METER EQUIVALENCY RATIO
1-INCH	1
3-INCH	16
4-INCH	25
6-INCH	50
8-INCH	80
10-INCH	128*

^{* (}calculated by linear proportion)

ALL FIRE-LINE METERS HAVE A CONNECTION FEE OF \$3,780.00

SEWER TAPS

SEWER TAPS:

Size of Meter Single-Family Residential <u>Cost</u> \$3,600.00

*** All Commercial sewer fees will be determined by formulas. See formulas and calculation.

SEWER TAP CALCULATION FOR COMMERCIAL TAPS LARGER THAN 2"

1. Ask for the total square footage of the commercial building, what the building will be used for, and the number of employees.

Then:

- 1. Take the total square footage (Building Size) and divide that number by 1,000 to reach (thousands of square feet number).
- 2. Find the type building in the list and then multiply the above number by the number beside the type building (Sewage flow, GPD).
- 3. Multiply that number by 400 (standard amount used by engineers to find the residence fee simple unit).
- 4. This will give you the equivalent residential unit
- 5. If this amount is < 1.0 then round up to = 1.0 (never use anything < than that.
- 6. Multiply that amount times the residential sewer tap fee of \$3,600.00.
- 7. That will give you the cost of the commercial sewer tap fee.

**If you have an Office/Warehouse you will need to calculate the square footage of warehouse X 50 GPD and also the square footage of the office space by 175 GPD

Example:

75,000 square foot building divided by $1,000 = 75 \times 100 = 7500$ divided by 400 = 18.75 ER Use $18.75 \times 3,600.00 = $67,500.00$

TYPE OF BUILDING

SEWAGE FLOW, GPD (PER CAPITA, UNLESS NOTED)

virport	
Passenger	5
Employee	25
Apartments	
1 Bedroom	200
2 Bedroom	300
3 Bedroom	400
Clubhouse	500
Auditorium, Convention Center, Assembly Halls,	
(Does not include Food Services)	
Per Capita (Maximum Capacity)	10
Bar, Tavern	
Does not include Food Services) Per Seat	ፖስ <u>ም</u>
Per Seat	25
Camping Grounds (Overnight)	
Per Square	175
Car Wash (Coin Operated)	75 0/ Bay
Church	
(Does not include Food Service nor Day Schools)	
Per Seat	5
Commercial Laundries	
Per Machine	640
Country Club	
Resident Member	100
Non Resident Member	25
Hospital	
Per Bed	200
Industrial – Light	
Employee (or use Warehouse)	25
*Industrial – Heavy	Base Flow determined by data supplied
*Laundries	400/Machine
Nursing Homes	·
Per Bed	125
Employee	25

Motel, Hotel		A AA
Per Unit/W Restaurant		100
Per Unit/WO Restaurant		75
Offices		
Per 1,000 square feet		100
		(or GPD Per Employee)
Office/Warehouse		
Per 1,000 square feet	Warehouse-	50 GPD
	+ Office- @	(or 25% as 0.24) 175 GPD / 1,000 sq ft.
	Office- @	1/3 GPD / 1,000 Sq 1t.
Warehouse		a o marila a da a a a a a a a a a a a a a a a a
No production gfstorage only		1-2 Bathrooms-\$1,200.06
Picnic Areas, Parks		
Per Capita		10
Per Capita with Showers		2 5
Police, Fire Station		
Resident Employee (Food Service	included)	75
Day Employee (No Food Service)		25
RESIGNATE DE LA COMPANIONE		
(attached or detached) and each i	unit supports	
an individual building permit	•	400
Rest Stop		· · · · · · · · · · · · · · · · · · ·
Per Visitor		5
Employee		25
Restaurant	ALLE CARREST AND A STATE OF THE	
Per Seat		50
Per Seat @ Bar		25
Fast Foods-Per Seat		30
Schools		12/Student
If Cafeteria & Gym Exists, add		8/Student
,		
Service Station		
Per Car		10
Employee		25
*With Car Wash Add		750
Stores, Shopping Center		
	waste only)	100
Per 1,000 Sq. Ft. (includes toilet v	, , , , , , , , , , , , , , , , , , ,	
the state of the s		
Per 1,000 Sq. Ft. (includes toilet v		20

, i

Theater (Regular)	
Per Seat	5
4	
Trailer Park	
Adults Only	200/Space
Mixed	300/Space
Any Other Facility	25/Person

• If water saver devices or recycle devices are used for car washes or laundries, flow may be based on their engineer's water use calculations.

The tap fee for any service will be determined by the best information available to the City. Any discharger of process waste will be responsible for furnishing estimates of the amount of strength of the waste to be discharged. The tap fee for dischargers of process waste will be subject to an upward adjustment if it is found that the strength of waste is different from that of domestic waste.

SEWER TAP CALCULATION FOR COMMERCIAL TAPS LARGER THAN 2"

1. Ask for the total square footage of the commercial building, what the building will be used for, and the number of employees.

Then:

- 1. Take the total square footage (Building Size) and divide that number by 1,000 to reach (thousands of square feet number).
- 2. Find the type building in the list and then multiply the above number by the number beside the type building (Sewage flow, GPD).
- 3. Multiply that number by 400 (standard amount used by engineers to find the residence fee simple unit).
- 4. This will give you the equivalent residential unit
- 5. If this amount is < 1.0 then round up to = 1.0 (never use anything < than that.
- 6. Multiply that amount times the residential sewer tap fee of \$3,600.00.
- 7. That will give you the cost of the commercial sewer tap fee.

**If you have an Office/Warehouse you will need to calculate the square footage of warehouse X 50 GPD and also the square footage of the office space by 175 GPD

Example:

75,000 square foot building divided by $1,000 = 75 \times 100 = 7500$ divided by 400 = 18.75 ER Use $18.75 \times 3,600.00 = $67,500.00$

Scott Emmons @ NCWSA (770) 385-3920

	WATER	COS 2022	PROPOSED FY23		
	CLASS	RATES	RATES		
	CDASS	MATES	RAILS	:	
	RESIDENTIAL INSIDE				
믬	Base	\$19.77	\$13.77	Usage: 3 kGal	Usage: 12 kGal
S	Tier Usage			Y1	Y1
Ŧ	First 3 kGal	6.59	1.18	\$17.30	\$32.28
Ā	Next 3 kGal		1.47	Current	Current
RESIDENTIALINSIDE	Over 6 kGal		1.76	\$19.77	\$79.08
8				Proposed-Current	Proposed-Current
S	Total RES IN	\$8.51	\$5.50	(\$2.47)	(\$46.80)
ď				% Increase	% Increase
				-14%	-145%
	COMMERCIALINSIDE				
	Base	\$19.77	\$13.77		
8	base	\$25.63	\$25.63	Usage: 3 kGal	Usage: 12 kGal
ø	Tier Usage	Q23.00	Ψ23.00	Y1	Y1
3	First 3 kGal	6.59	7.80	\$37.16	\$136.58
ZIA.	Next 3 kGal		9.75	Current	Current
COMMERCIAL INSIDE	Over 6 kGal		11.70	\$19.77	\$79.08
Е				Proposed-Current	Proposed-Current
Ω̈́	Total COM IN	\$7.37	\$12.07	\$17.39	\$57.50
٥				% Increase	% Increase
				47%	42%
	I				
	COMMERCIAL MED	640.77	640.77		U 220 kg-l
	Base 1" Base 2"	\$19.77	\$13.77	Usage: 57 kGal Y1	Usage: 228 kG al
	Base 3"	\$25.63 \$38.88	\$27.54 \$41.31		Y1
	Base 4"	\$46.13	\$110.16	\$411.17 Current	\$2,100.12 Current
	Base 6"	\$66.63	\$247.86	\$375.63	\$1,502.52
DERCIAL DED	base o	\$00.03	Ş247.00	Proposed-Current	Proposed-Current
Н	Tier Usage			\$35.54	\$597.60
AI.	First 3 kGal	6.59		% Increase	% Increase
ĕ	Next 3 kGal			9%	28%
	Over 6 kGal				
8					
0	Tier Usage				
	First 57 kGal		6.97		
	Next 57 kGal		8.71		
	Over 114 kGal		10.46		
	Total COM MED	\$5.80	\$9.71		

	WATER	COS 2022	PROPOSED FY23		
	_CLASS	RATES	RATES		
	MUNICIPAL				
	Base 1"	\$19.77	\$13.77	Usage: 9 kGal	Usage: 9 kGal
	Base 2"	\$38.88	\$27.54	Y1	Y1
ᇂ				\$46.12	\$46.12
늉	Tier Usage			Current	Current
MUNICIPAL	All kGal	6.59	3.59	\$59.31	\$59.31
1				Proposed-Current	Proposed-Current
	Total MUNI	\$8.68	\$5.59	(\$13.19)	(\$13.19)
				% Increase	% Increase
				-29%	-29%
	NON-PROFIT IN				
	Base	\$19.77	\$13.77	Usage: 3 kGal	U sage : 12 kG al
Ξ				Y1	Y1
E	Tier Usage			\$17.30	\$32.28
2	First 3 kGal	6.59	1.18	Current	Current
Ē	Next 3 kGal		1.47	\$19.77	\$79.08
NON-PROFIT IN	Over 6 kGal		1.76	Proposed-Current	Proposed-Current
Z	T-I-I NON PROFIN	625.50	640.00	(\$2.47)	(\$46.80)
	Total NON-PROF IN	\$26.59	\$18.38	% Increase	% Increase
	Other Revenue			-14%	-145%
	EDUCATION				
	Base 1"	\$19.77	\$13.77	Usage: 73 kGal	Usage: 292 kGal
	Base 2"	\$25.63	\$27.54	Y1	Y1
	Base 3"	\$38.88	\$41.31	\$706.88	\$3,652.60
		,	*	Current	Current
	Tier Usage			\$481.07	\$1,924.28
8	First 3 kGal	\$6.59		Proposed-Current	Proposed-Current
Ē	Next 3 kGal	·		\$225.81	\$1,728.32
EDUCATION	Over 6 kGal			% Increase	% Increase
蓝				32%	47%
	Tier Usage				
	First 73 kGal		9.49		
	Next 73 kGal		11.87		
	Over 146 kGal		14.24		
	Total EDUCATION	\$6.25	\$10.48		

	WATER	COS 2022	PROPOSED FY23		
	CLASS	RATES	RATES		
	RESIDENTIAL OUTSIDE				
SIDENTIALOUTSIDE	Base	\$19.77	\$13.77	Usage: 3 kGal	Usage: 12 kGal
Ë	Tier Usage			Y1	Y1
5	First 3 kGal	6.59	1.18	\$17.30	\$32.28
ď	Next 3 kGal		1.47	Current	Current
Ε	Over 6 kGal		1.76	\$19.77	\$79.08
Ŗ				Proposed-Current	Proposed-Current
0	Total RES OUT	\$7.82	\$4.88	(\$2.47)	(\$46.80)
ž				% Increase	% Increase
				-14%	-145%
ō	RESIDENTIAL COVINGTO	N			
Ę	Base	\$19.77	\$13.77	Usage: 3 kGal	Usage: 12 kGal
Ē	Tier Usage	,	,	Y1	Y1
õ	First 3 kGal	6.59	1.18	\$17.30	\$32.28
3	Next 3 kGal		1.47	Current	Current
₹	Over 6 kGal		1.76	\$19.77	\$79.08
Z				Proposed-Current	Proposed-Current
RESIDENTIAL COVINGT	Total RES COV	\$7.70	\$4.94	(\$2.47)	(\$46.80)
ů				% Increase -14%	% Increase -145%
	NON-PROFIT OUT Base	\$19.77	\$13.77	Hearn 2 kCal	Hearn: 12 kCal
ш	Tier Usage	\$15.77	\$15.77	Usage: 3 kGal Y1	Usage: 12 kGal Y1
OUTSIDE	First 6 kGal	6.59	1.18	\$17.30	\$32.28
Ë	Next 6 kGal	5.22	1.47	Current	Current
ŏ	Over 12 kGal		1.76	\$19.77	\$79.08
Ė				Proposed-Current	Proposed-Current
ē	Total NON-PROF OUT	\$8.58	\$3.66	(\$2.47)	(\$46.80)
÷				% Increase	% Increase
A ON-P				-14%	-145%
•	Changes				
	Margin\$				
	Margin%				
	PROJECT JANE				
	Base	\$19.77	\$247.86	Usage: 1,248 kGal	Usage: 1,248 kGal
ANA	Tier Usage			Y1	Y1
5	Over 3 kGal	6.59	11.55	\$14,661.43	\$14,661.43
5	Total DROJECT JANE	00.50	644.75	Current	Current
KOZECI	Total PROJECT JANE	\$6.59	\$11.75	\$8,224.32	\$8,224.32
ž				Proposed-Current \$6,437.11	Proposed-Current \$6,437.11
•				% Increase	% Increase
				% Increase 44%	76 IIICrease 44%
				. 170	1.276

	SEWER	COS 2022	PROPOSED FY23		
	CLASS	RATES	RATES	=	
	DECIDENTIAL INCIDE				
ш	RESIDENTIAL INSIDE Base	\$21.68	\$13.77	Lleage, 2 kCal	Headay 12 kCal
₫	Tier Usage	\$21.08	\$13.77	Usage: 3 kGal Y1	Usage: 12 kGal Y1
2	First 3 kGal	7.23	1.99	\$19.75	\$45.16
7	Next 3 kGal	7.23	2.49	Current	Current
Ē	Over 6 kGal		2.99	\$21.68	\$86.75
Θ	Over o Rour		2.33	Proposed-Current	Proposed-Current
RESIDENTIAL INSIDE	Total RES IN	\$9.54	\$6.65	(\$1.93)	(\$41.59)
8		, , ,	,	% Increase	% Increase
				-10%	-92%
	COMMERCIAL INSIDE				
H	Base	\$21.68	\$13.77	Usage: 3 kGal	Usage: 12 kGal
2	Tier Usage			Y1	Y1
Ē	First 3 kGal	7.23	1.99	\$19.75	\$45.16
₹	Next 3 kGal		2.49	Current	Current
8	Over 6 kGal		2.99	\$21.68	\$86.75
COMMERCIAL INSIDE		4	4	Proposed-Current	Proposed-Current
ĕ	Total COM IN	\$24.78	\$9.86	(\$1.93)	(\$41.59)
٥				% Increase	% Increase
	•			-10%	-92%
	COMMERCIAL MED				
	Base 1"	\$21.68	\$13.77	Usage: 33 kGal	Usage: 132 kGal
	Base 2"	\$25.63	\$27.54	Y1	Y1
	Base 3"	\$38.88	\$41.31	\$277.77	\$1,399.77
	Base 4"	\$46.13	\$110.16	Current	Current
٩	Base 6"	\$66.63	\$247.86	\$238.58	\$954.35
ERCIAL MED				Proposed-Current	Proposed-Current
A	Tier Usage	47.00		\$39.19	\$445.42
ឆ្ល	First 3 kGal	\$7.23		% Increase	% Increase
	Next 3 kGal			14%	32%
COMIN	Over 6 kGal				
ວ	Tier Usage				
	First 33 kGal		8.00		
	Next 33 kGal		10.00		
	Over 66 kGal		12.00		
			22.00		
	Total COM MED	\$7.35	\$14.72		

	SEWER	COS 2022	PROPOSED FY23		
	CLASS	RATES	RATES	-	
	MUNICIPAL				
	Base 1"	\$21.68	\$13.77	Usage: 9 kGal	Usage: 9 kGal
	Base 2"	\$38.88	\$27.54	Y1	Y1
MUNICIPAL				\$48.86	\$48.86
-	Tier Usage			Current	Current
ž	All kGal	7.23	3.90	\$65.06	\$65.06
3				Proposed-Current	Proposed-Current
_	Total MUNI	\$17.25	\$22.49	(\$16.20)	(\$16.20)
				% Increase	% Increase
				-33%	-33%
	NON-PROFIT IN				
	Base	\$21.68	\$13.77	Usage: 3 kGal	Usage: 12 kGal
z	Tier Usage			Y1	Y1
Е	First 3 kGal	7.23	1.99	\$19.75	\$45.16
NON-PROFIT IN	Next 3 kGal		2.49	Current	Current
E.	Over 6 kGal		2.99	\$21.68	\$86.75
Ž				Proposed-Current	Proposed-Current
ž	Total NON-PROF IN	\$10.84	\$22.65	(\$1.93)	(\$41.59)
				% Increase	% Increase
				-10%	-92%
	EDUCATION				
	Base 1"	\$21.68	\$21.68	Usage: 3 kGal	Usage: 12 kGal
	Base 2"	\$25.63	\$25.63	Y1	Y1
z	Base 3"	\$38.88	\$38.88	\$27.66	\$53.07
NO.				Current	Current
EDUCAT	Tier Usage			\$21.68	\$21.68
Ž	First 3 kGal	\$7.23	1.99	Proposed-Current	Proposed-Current
H	Next 3 kGal		2.49	\$5.98	\$31.39
	Over 6 kGal		2.99	% Increase	% Increase
				22%	59%
	Total EDUCATION	\$10.41	\$10.57		

	SEWER	COS 2022	PROPOSED FY23		
	CLASS	RATES	RATES	L	
	RESIDENTIAL COVINGTOR				
	Base	\$21.68	\$13.77	Usage: 3 kGal	Usage: 12 kGal
8	Tier Usage	Ų22.00	Ų23,	Y1	Y1
3	First 3 kGal	7.23	1.99	\$19.75	\$45.16
₫	Next 3 kGal	7.23	2.49	Current	Current
Ę	Over 6 kGal		2.99	\$21.68	\$86.75
8	Over o Rodi		2.55	Proposed-Current	Proposed-Current
RESIDENTIAL COV	Total RES COV	\$8.42	\$5.87	(\$1.93)	(\$41.59)
2	rotar NES COV	Ç0.42	43.07	% Increase	% Increase
				-10%	-92%
				1070	3270
	COMMERCIAL OUTSIDE				
	Base 1"	\$21.68	\$21.68	Usage: 30 kGal	Usage: 120 kGal
	Base 2"	\$25.63	\$25.63	Y1	Y1
ш		,	,	\$141.27	\$649.55
믏	Tier Usage			Current	Current
Ĕ	First 3 kGal	7.23		\$216.89	\$650.69
ō	Next 3 kGal			Proposed-Current	Proposed-Current
₹	Over 6 kGal			(\$75.62)	(\$1.14)
COMMERCIAL OUTSIDE				% Increase	% Increase
핕	Tier Usage			-54%	0%
Ē	First 30 kGal		3.99		
ខ	Next 30 kGal		4.98		
	Over 60 kGal		5.98		
	Total COM OUT	\$10.93	\$11.77		
	PROJECT JANE				
	Base	\$68.54	\$247.86	Usage: 1,248 kGal	Usage: 1,248 kGal
뿢	ner osage			Y1	Y1
4	Over 3 kGal	7.23	8.89	\$11,338.46	\$11,338.46
5				Current	Current
PROJECT JAN	Total NON-PROF OUT	\$7.27	\$9.08	\$9,069.89	\$9,069.89
é				Proposed-Current	Proposed-Current
•				\$2,268.57	\$2,268.57
				% Increase	% Increase
				20%	20%



TO: Solar Participants

FROM: MEAG Power

DATE: June 30, 2023

SUBJECT: Third Amendment to the Power Purchase Contract ("PPC") between

Municipal Electric Authority of Georgia and the Undersigned

Participant

Attached for your consideration and approval is a third amendment to your Solar Power Purchase Contract (PPC). This third amendment will increase your entitlement share to the output received under the Solar Purchase Power Agreement (SPPA) in accordance with your expressed interest in acquiring all or a portion of the now unsubscribed 0.6589520 MWs.

MEAG Power is requesting an expedited approval of this third amendment, with a deadline of July 14th, in order to maintain the project schedule and November 2024 Commercial Operation date.

Please contact your Regional Manager with any questions.

THIRD AMENDMENT TO THE POWER PURCHASE CONTRACT BETWEEN MUNICIPAL ELECTRIC AUTHORITY OF GEORGIA AND THE UNDERSIGNED PARTICIPANT

This Third Amendment to the Power Purc	chase Contract (this "Amendment"), made and
entered into as of, 7	2023, by and between the Municipal Electric
Authority of Georgia (the "Authority" or "MEA	G Power"), a public body corporate and politic
and a public corporation and an instrumentality of	f the State of Georgia, created by the provisions
of the Municipal Electric Authority Act, Ga. L. 19	76, p. 107, as amended (the "Act"), and the City
of Oxford (a "Solar Participant"), a political sub	division of the State of Georgia.

WITNESSETH:

WHEREAS, the Authority has previously entered into the Power Purchase Contract ("PPC") made and entered as of August 11, 2021, with the City of Oxford;

WHEREAS, Section 1.2 of the PPC established the calculation for determining the Solar Participant's Entitlement Share. The City was notified of its awarded MW amount and Entitlement Share in a letter dated September 21, 2021 from Peter M. Degnan;

WHEREAS, the Authority and the Solar Participant amended the PPC pursuant to that certain First Amendment to the PPC, dated October 20, 2022, whereby Section 1.1 of the PPC was amended by adding Exhibit B to the PPC (incorporating into the PPC Amendment No.1 to the Solar Power Purchase Agreement (SPPA);

WHEREAS, the Authority and certain Solar Participants further amended the PPC by executing Amendment No. 2 to the SPPA;

WHEREAS, one Solar Participant with an awarded MW amount of 0.6589520 MWs has elected not to continue in the Solar Project;

WHEREAS, other Solar Participants have expressed an interest in acquiring all or a portion of the now unsubscribed 0.6589520 MWs;

NOW, THEREFORE, for and in consideration of the premises and mutual covenants and agreements hereinafter set forth, it is agreed by and between the parties hereto as follows:

1.

The City agrees to increase its Entitlement Share of the Solar Project in accordance with the following formula:

- (a) The calculation reflecting each City's existing entitlement share as a percentage of the total entitlement shares of the Solar Participants entering into this Third Amendment.
 That percentage share will be multiplied by the unsubscribed 0.6589520 MWs to determine the increase of the Solar Participants MW amount.
- (b) That MW amount increase will then be added to the City's awarded MW amount from the September 21, 2021 letter (Adjusted MWs), and the City's new Entitlement Share will be the Adjusted MWs divided by the number of MWs comprising the Solar Project (80 MWs).

2.

All other provisions of the Power Purchase Contract between Municipal Electric

Authority of Georgia and the Solar Participant shall remain in full force and effect and binding upon the parties hereto.

3.

In witness whereof, the Authority has caused this Amendment to be executed in its corporate name by its duly authorized officers and the Authority has caused its corporate seal to be hereunto impressed and attested; the Solar Participant has caused this Amendment to be executed in its corporate name by its duly authorized officers and its corporate seal to be hereunto

impressed and attested, and delivery hereof by the Authority to the Solar Participant is hereby acknowledged, all as of the day and year first above written.

MUNICIPAL ELECTRIC AUTHORITY OF GEORGIA

	By:
	Title: President and CEO
ATTEST:	
By:	
Name:	
Title:	
(SEAL)	

CITY OF OXFORD

	By:	
	Name:	
	Title:	
ATTEST:		
By:		
Name:		
Title:		

To Whom It May Concern,

Please consider writing a letter of support to the City of Oxford for the opportunity we are seeking to build what we hope to be a 10-foot multi-use trail on Soule Street. Please see below for details.

This would be a great opportunity to tie the Turkey Creek and Dried Indian Creek Trails together and to link to the Yellow River Trail, the County has contemplated. Of course, it would also serve as a way to bind together the City with an East-West Connection with the two North-South trails we will eventually have running on either side of the City (Turkey Creek and Dried Indian Creek).

Letters may be emailed to me, Bill Andrew, at <u>bandrew@oxfordgeorgia.org</u> and should be addressed to:

Mayor David S. Eady Oxford City Hall 110 W. Clark Street Oxford, GA 30054

https://opb.georgia.gov/improving-neighborhood-outcomes-disproportionally-impacted-communities

Atkins Engineering told us about this grant last week and we are working on it as best we can as it is due November 18. There is no match required but we are thinking the city might want to cover engineering and the grant cover construction.

We are planning to apply for the sidewalk (actually, hoping for a 10-foot multi-use path) on the entirety of East and West Soule Street from Hull Street to Dried Indian Creek. We would also look to replace at least the culvert on Turkey Creek. The culvert on Dried Indian Creek would probably be around \$1M and may cause us to not be considered as the grant is for up to \$2M and with about half on one culvert would look like we are using the sidewalk as a foil to get the culvert done...but we are discussing this.



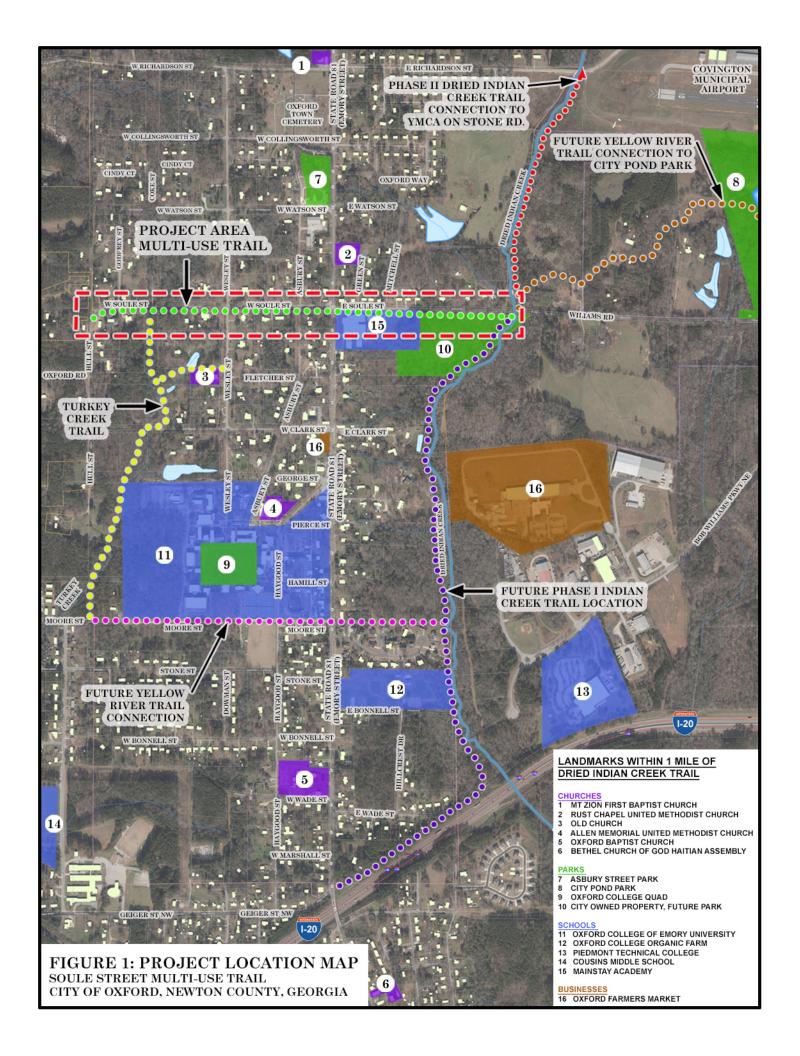
Turkey Creek on W. Soule Street - 36" Steel Pipe that is approximately 40 years old.



Dried Indian Creek on E. Soule Street - 9'x6' Triple Boxed Concrete Culvert that is approximately 11 year's old. The County does not feel it would support the weight for commercial/industrial development that is contemplated near this site.

999-2015	MS4 FACILITY	0	EA	175000.00	\$0.00
999-2015	BRIDGE CONSTRUCTION, DRY INDIAN CREEK	4758	SF	160.00	\$761,280.00
999-2015	REM EXISTING BRIDGE, DRY INDIAN CREEK	1500	SF	60.00	\$90,000.00

This is a screenshot from a recent rough budget the County put together for this new bridge.



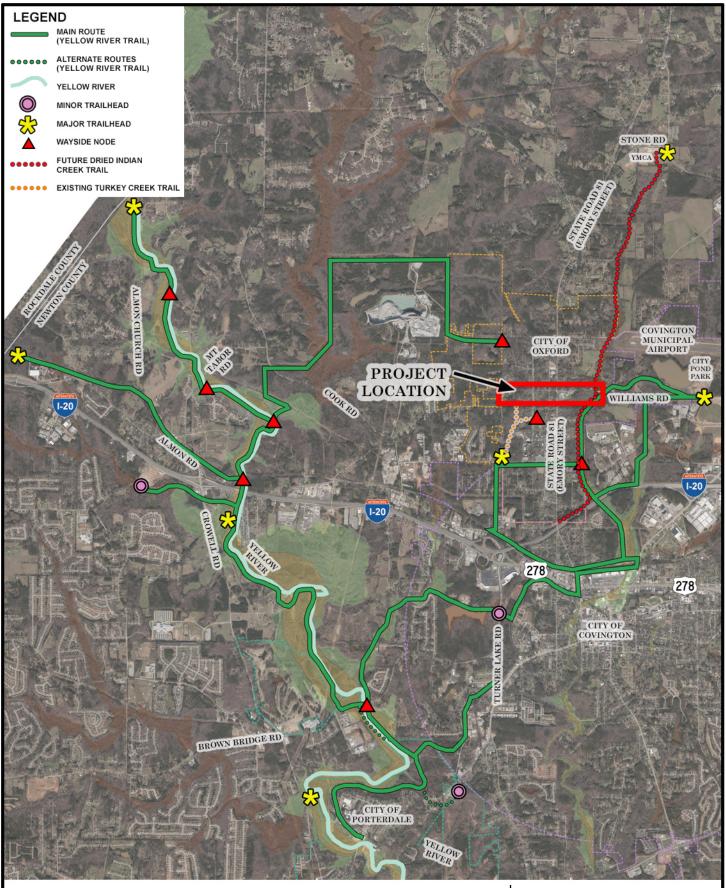


FIGURE 2: NEWTON COUNTY YELLOW RIVER PLANNED TRAIL NETWORK WITH SOULE STREET MULTI-USE TRAIL NEWTON COUNTY, GEORGIA

YELLOW RIVER TRAIL ALIGNMENT WAS TAKEN FROM THE YELLOW RIVER TRAIL SYSTEM MASTER PLAN UPDATE, DATED OCTOBER 15, 2021.

1,800' 3,600 SCALE: 1 INCH = 3,600 FEET





Brian P. Kemp Kelly Farr
Governor Director

State Fiscal Recovery Funds

Post Award Frequently Asked Questions

This document contains answers to frequently asked questions OPB has received regarding the State Fiscal Recovery Grant Program and the post award process. Applicants should refer to the US Department of Treasury Final Rule and corresponding Final Rule FAQs, as well as the OPB website for links to federal guidance and OPB resources for grantees.

DISCLAIMER: This document is intended to serve as a guide to the grant application process for prospective applicants seeking grant funding from Georgia's allotment of the Coronavirus State Fiscal Recovery Fund (CSFRF). This guidance is not intended to address eligible uses of CSFRF and is not exhaustive, binding, or final. The U.S. Treasury continues to update its guidance. This federal guidance is binding upon the State as well as all grant recipients.

Expectations

General expectations include but are not limited to understanding and following the rules and regulations outlined for CSFRF in:

- Department of US Treasury Final Rule;
- Department of US Treasury Final Rule FAQs;
- Policy Requirements including 2CFR 200;
- OPB's Program, Reporting, and Compliance Requirements as well as the Terms & Conditions Agreement for the respective grant award; and
- The grantee's own organizational policies and procedures.

Additionally, as a grantee, you are required to:

- Fulfill the project expectations of your award;
- Ensure financial and performance benchmarks are met; and
- Strictly adhere to your project's objective, budget, and timeline.

Uniform Guidance

The following 2 C.F.R. policy requirements apply to <u>21.027 assistance listing</u> for Coronavirus State and Local Fiscal Recovery Funds (*CSLFRF or SLFRF*), Coronavirus State Fiscal Recovery Fund (*CSFRF*) and Coronavirus Local Fiscal Recovery Fund (*CLFRF or LFRF*):

- Subpart B, General Provisions;
- Subpart C, Pre-Federal Award Requirements and Contents of Federal Awards;

- Subpart D, Post Federal; Award Requirements;
- Subpart E, Cost Principles; and
- Subpart F, Audit Requirements.

(The following guidance has been taken from the US Department of Final Rule FAQ as of April 27, 2022 https://home.treasury.gov/system/files/136/SLFRF-Final-Rule-FAQ.pdf)

1. (13.1) What provisions of the Uniform Guidance for grants apply to these funds? Will the Single Audit requirements apply? (US Department of Treasury FAQ 13.1)

"Most of the provisions of the Uniform Guidance (2 C.F.R. § 200) apply to this program, including the Cost Principles and Single Audit Act requirements. Recipients should refer to the Assistance Listing for detail on the specific provisions of the Uniform Guidance that do not apply to this program. The Assistance Listing will be available at https://sam.gov/fal/7cecfdef62dc42729a3fdcd449bd62b8/view. For information related to Single Audit requirements specifically, please refer to the Compliance Supplement materials released by the Office of Management and Budget."

2. Do federal procurement requirements apply to SLFRF? (US Department of Treasury FAQ 13.2)

"Yes. The procurement standards for federal financial assistance are located in the Uniform Administrative Requirements, Cost Principles, and Audit Requirements for Federal Awards at 2 C.F.R. § 200.317 through 2 C.F.R. § 200.327 and apply to procurements using SLFRF funds. Pursuant to 2 C.F.R. § 200.317, recipients that are non-state entities, such as, metropolitan cities, counties, non-entitlement units of local government, and Tribes must comply with the procurement standards set forth in 2 C.F.R. § 200.318, through 2 C.F.R. § 200.327, when using their SLFRF award funds to procure goods and services to carry out the objectives of their SLFRF award. States, the District of Columbia, and U.S. Territories must follow their own procurement policies pursuant to 2 C.F.R. § 200.317, as well as comply with the procurement standards set forth at 2 C.F.R. § 200.321 through 2 C.F.R. § 200.323, and 2 C.F.R. § 200.327 when using their SLFRF award funds to procure goods and services to carry out the objectives of their SLFRF award. See also SLFRF Award Terms and Conditions. Recipients are prohibited from using SLFRF funds to enter into subawards and contracts with parties that are debarred, suspended, or otherwise excluded from or ineligible for participation in Federal assistance programs. See 2 C.F.R. § 200.214. Moreover, a contract made under emergency circumstances under the Coronavirus Relief Fund (CRF) cannot automatically be transferred over to SLFRF. These programs are subject to different treatment under the Uniform Guidance. Under the CRF program, recipients are permitted to use their own procurement policies to acquire goods and services to implement the objectives of the CRF award. Under the SLFRF program, recipients are required to follow the procurement standards set out in 2 C.F.R. § 200. (Uniform Guidance) pursuant to the SLFRF Award Terms and Conditions executed by the recipients in connection with their SLFRF awards."

3. What is the threshold for competitive bidding for my government? (US Department of Treasury FAQ 13.3)

"As stated above, recipients are required to comply with the procurement standards set forth in 2 C.F.R. § 200.317 through 2 C.F.R. § 200.327 of the Uniform Administrative Requirements, Cost Principles, and Audit Requirements for Federal Awards (Uniform Guidance). Pursuant to 2 C.F.R. § 200.317, States, the District of Columbia, and U.S. Territories should refer to the competitive bidding thresholds described in their own procurement policies and procedures. Other non-federal entities, such as metropolitan cities, counties, non-entitlement units of local government, and Tribes must adhere to the competitive bidding thresholds set forth in 2 C.F.R. § 200.320 for the relevant procurement methods.

2 C.F.R. § 200.320 describes methods of procurement based on two procurement thresholds:: the Micro purchase threshold (MPT) and the Simplified Acquisition Threshold (SAT).

• Micro-purchase threshold (MPT) - 2 C.F.R. § 200.320(a)(1): Purchase of supplies and services for a price below the MPT, currently set at \$10,000, are not required to be solicited competitively. However, there are circumstances when a recipient may have a MPT that is greater than \$10,000. For example, all non-Federal entities may increase their MPT up to \$50,000 if they follow the protocols described in 200.320(a)(1)(iv). Additionally, nonfederal entities such as metropolitan cities, counties, non-entitlement units of local government, and Tribes may use their own MPT if they follow the protocols described in 200.320(a)(1)(iv).

Simplified Acquisition Threshold (SAT) - 2 C.F.R. § 200.320(a)(2): Purchases of property and services at a price above the recipient's MPT and below the SAT, currently set at \$250,000, may be made following the small purchase procedures described in the definition of SAT in 2 C.F.R. §200.1 and 2 C.F.R. § 200.320(a)(2). Procurement of property and services at a price above the SAT must follow the formal procurement methods outlined in 2 C.F.R. § 200.320(b)."

4. Can a recipient prequalify firms for projects funded with SLFRF? (US Department of Treasury FAQ 13.4)

"The Uniform Guidance permits recipients to use prequalified lists of persons, firms, or products so long as a list is current and includes enough qualified sources to ensure maximum open and free competition. The Uniform Guidance does not specifically define the term "current" for purposes of 2 C.F.R. § 200.319(e), and Treasury has not adopted additional guidance regarding this requirement as it applies to the SLFRF. As such, recipients must determine when a prequalified list would be sufficiently current, and a recipient must not preclude potential bidders from qualifying during the solicitation period. See 2 C.F.R. § 200.319(e).

Furthermore, recipients may not utilize this provision to avoid conducting their procurement transactions in a manner that provides for full and open competition. Recipients should be

mindful that other provisions of the Uniform Guidance inform the procurement requirements. For example, metropolitan cities, counties, non-entitlement units of local government, and Tribes must have and use documented procurement procedures, consistent with binding State, local, and Tribal laws and regulations. See.2 C.F.R. § 200.318(a)."

5. Where can one find the most current information on assuring minority owned businesses are included in the awards process? (US Department of Treasury FAQ 13.5)

"The most up-to-date information on assuring that minority-owned businesses are included in the procurement process is located in 2 C.F.R. § 200.321, Contracting with small and minority businesses, women's business enterprises, and labor surplus area firms."

6. Is there certain language that needs to be included in a bidding package? (US Department of Treasury FAQ 13.6)

"Treasury does not require that there be specific language included in bidding packages, but SLFRF recipients must ensure all contracts made with SLFRF award funds contain the applicable contract provisions listed in 2 C.F.R. § 200, Appendix II."

- 7. Are recipients allowed to leverage existing contracts? (US Department of Treasury FAQ 13.7) "Recipients may leverage existing contracts for SLFRF activities if the existing contracts conform to the procurement standards in the Uniform Administrative Requirements, Cost Principles, and Audit Requirements for Federal Awards in 2 C.F.R. § 200 (Uniform Guidance). States, the District of Columbia, and U.S. Territories must follow their own procurement policies pursuant to 2 C.F.R. § 200.317 as well as comply with the procurement standards set forth at 2 C.F.R. § 200.321 through 2 C.F.R. § 200.323, and 2 C.F.R. § 200.327. All other recipients must follow 2 C.F.R. § 200.318, General procurement standards, through 200.327, Contract provisions."
- 8. Would an interlocal agreement—an agreement entered into between governments to effectuate an eligible use of the funds—or a cooperative purchase agreement need to be bid out? (US Department of Treasury FAQ 13.8)

"States, the District of Columbia, and U.S. Territories must follow their own procurement policies pursuant to 2 C.F.R. § 200.317 as well as comply with the procurement standards set forth at 2 C.F.R. § 200.321 through 2 C.F.R. § 200.323, and 2 C.F.R. § 200.327. All other recipients must follow 2 C.F.R. § 200.318, *General Procurement Standards*, through § 200.327, *Contract Provisions*. Recipients should consult the applicable procurement standards or policies to determine whether a cooperative purchase agreement must be bid out. Information on when competition is required and when exceptions to competition are permitted are located in 2 C.F.R. § 200.319, *Competition*, and 2 C.F.R. § 200.320, *Methods of Procurement to be Followed*.

It is permissible for recipients to use interlocal agreements but procurement standards set forth in the Uniform Guidance may still apply."

9. How is a "contract" different than a "subaward? (US Department of Treasury FAQ 13.9)

"The Uniform Administrative Requirements, Cost Principles, and Audit Requirements for Federal Awards in 2 C.F.R. § 200 (Uniform Guidance) provides definitions for "contract" and "subaward." A contract is a legal instrument by which a recipient or subrecipient purchases property or services needed to carry out the project or program under a federal award. A subaward is distinct from a contract in that a subaward is an award provided by a recipient of a federal award to a subrecipient to carry out part of a federal award on behalf of the recipient. Recipients may make subawards through any form of legal agreement, including an agreement that the recipient considers a contract. See 2 C.F.R. § 200.331 for more information on the differences between contracts and subawards."

10. What other background laws must recipients comply with? (US Department of Treasury FAQ 13.10)

"SLFRF recipients must comply with all laws outlined in the SLFRF Award Terms and Conditions that the recipients accepted in connection with their SLFRF award and all other applicable executive orders, federal statutes, and regulations in carrying out their SLFRF award. Recipients must also provide for such compliance by other parties in any agreements it enters into with other parties relating to the award. The award terms listed specific statutes and regulations that apply to the award, but the award terms made clear that these lists were not exclusive. Particularly in the case of the SLFRF, it's not possible to enumerate the full list of federal statutes, regulations and executive orders that may be applicable to the award given that the range of eligible uses of funds is so broad, including the provision of government services."

11. How does Treasury treat program income? (US Department of Treasury FAQ 13.11)

"Per 2 C.F.R. § 200.307, Treasury is specifying here that recipients may add program income to the Federal award. Any program income generated from SLFRF funds must be used for the purposes and under the conditions of the Federal award. Program income includes but is not limited to income from fees for services performed, the use or rental of real or personal property acquired under federal awards, the sale of commodities or items fabricated under a federal award, license fees and royalties on patents and copyrights, and principal and interest on loans made with federal award funds. Interest earned on advances of federal funds is not program income. For more information on what constitutes "Program Income" please see 2 C.F.R. § 200.1."

12. Does COVID-19 and the national emergency qualify as "exigency" as a special circumstance under 2 C.F.R. § 200.320 (c) in which a noncompetitive procurement can be used? If so, may a contract utilizing this special circumstance have a term that extends beyond the national emergency? For example, may a County execute a contract (without going through a competitive solicitation) immediately with a contractor to provide services with a term through the end of 2024, relying upon this special circumstance? (US Department of Treasury FAQ 13.12)

"The COVID-19 public health emergency does not itself qualify as a "public exigency or emergency" under 2 C.F.R. § 200.320 (c). In other words, a recipient may not justify a noncompetitive procurement simply on the basis that the procurement is conducted during the public health emergency or that the project is in response to the public health emergency.

Instead, the recipient must make its own assessment as to whether in the case of a particular project there is a public exigency or emergency that "will not permit a delay resulting from publicizing a competitive solicitation."

Note: The Final Rule permits funds to be used to cover costs incurred beginning on March 3, 2021, and ending December 31, 2024.

Post Award

1. What is the process to complete the award after award announcement?

All grantees must go through the post award onboarding process which includes the following:

- Terms and Conditions Agreement Execution
- Grants Management Portal Access
- Vendor Management Set Up
- Final Budget Approval

2. What is the deadline to sign the terms and conditions agreement?

All terms and conditions (T&C) must be signed within 60 days of dissemination.

3. What am I required to have prior to receiving payment?

All eligible payees are required to have a Unique Entity ID (UEI) as part of registration in addition to maintaining an active registration in the System for Award Management (SAM) (https://www.sam.gov). If the UEI is not active at the time of payment request, OPB cannot process your reimbursement for allowable activity. Additionally, Treasury requires the registration in SAM to be set to public. For instructions on how to update your profile, please check here.

Eligible payees must have a bank account enabled for Automated Clearing House (ACH) direct deposit. To facilitate this requirement, grantees will be asked to complete the vendor management form as part of post award onboarding.

Budgets

1. Am I required to submit a final budget for approval?

Yes, all budgets are required within 90 days of signing terms and conditions agreement and must include details on how the funds will be spent to the greatest extent possible. OPB may require final budgets be submitted prior to the 90 day timeframe for projects if the projects requires an more timely approval. Adequate detail should be provided in the budget narrative to justify the expense under the approved award.

Through the Budget Detail Worksheet submission process, OPB seeks to obtain the greatest level

of detail available to support budgeted amounts. Budgeted amounts for construction costs included in Section 6) Contracts Consultants Subawards may be entered using a multi-line detailed approach, or as a single line dollar value. If a single line dollar value is utilized, it must be accompanied by a supplemental schedule (PDF or XLS) breaking down the budget estimate to its lowest available level of detail. The supplemental schedule should disclose whatever information serves as the basis for the estimate, may include narratives, and is expected to include unit prices, quantities, labor rates, labor hours, equipment rates, equipment hours, percentages, past project data, and / or any other major assumptions used to derive the budgeted amount.

More information regarding budget detail can be found on OPB's <u>For Grantees</u> website under the Important Documents section.

2. How long does the budget approval process take?

All awards made under a competitive application process must submit a final budget for approval. The approval timeline depends on the communication needed between OPB Grants Division and the subrecipient with regards to any additional detail or justification. While infrastructure projects require a more complex validation process, OPB does not anticipate the approval process taking longer than 30 days from submission.

3. Am I able to adjust my budget after submission?

Budget Adjustments are used to modify an approved budget to reallocate funds among the budget categories. The original award amount may not be increased by this procedure. A budget modification can only be initiated, when an award has a final clearance or an approved budget. More information on adjustments can be found here.

A scope change should only be submitted after an initial final budget is approved. Your grant was awarded based on the components of your original application. Scope changes other than project location will not be considered until after an initial budget is approved. More information on scope changes can be found here.

Payment Request

1. What type of payment method will awards made under State Fiscal Recovery Funds reimbursement be subject to?

All awards made under State Fiscal Recovery Funds will be cost reimbursement method of payment unless otherwise specified.

Water/Sewer Infrastructure and Broadband Infrastructure awards may use a modified reimbursement method of payment.ⁱ

2. What is the cost reimbursement method?

Under the Cost Reimbursement method of payment, the grantee is required to finance its

operations with its own working capital. OPB will release approved payments to reimburse the grantee for actual cash disbursements supported by adequate documentation. Costs are only reimbursed when they have been *incurred* and paid.

Under the modified reimbursement method for Water/Sewer Infrastructure and Broadband Infrastructure projects, OPB will release approved payments to reimburse the grantee for obligations (costs for orders placed for contracts and services by the vendor of a subrecipient) for work performed on infrastructure project or goods purchased and delivered that require payment, supported by adequate documentation. Costs are only reimbursed when services are completed and/or goods are received and previously modified reimbursements have been validated through supporting documentation for proof of payment.

3. What do I need to receive a payment from a reimbursement request?

In order to receive any payment, an <u>awardee must be registered as a vendor with the</u> state and provide information to accept electronic ACH payments. All costs, whether in the approved final budget or not must be necessary and reasonable for the performance of the award and meet the policy requirements under 2 CFR 200 to include § 200.320 procurement requirements and § 200.403 Factors affecting allowability of costs.

As a recipient of State Fiscal Recovery Funds, your organization will likely find it necessary to purchase or "procure" professional services, supplies or equipment, in order to complete the work under your SFRF awards. These purchases must meet the federal requirements contained in the Procurement Standards of the Uniform Grant Guidance (UGG) published at 2 CFR Part 200. In preparation for submitting payment requests, grantees should be prepared to provide documentation to support each transaction for which reimbursement is being sought. This includes but is not limited to documented procurement procedures for any of the procurement used for the acquisition of property or services required under the award or sub-award. It is imperative that grantees prepare this documentation in advance. Grantees may view the reference guide on supporting documentation here.

4. How do I submit a request for reimbursement?

- Reimbursement requests, referred to as payment requests, will be submitted through the
 <u>Georgia Grants Portal</u> once all post award steps have been completed, and must include a
 payment request template. This template can be found under the important documents
 section of our For Grantees website https://opb.georgia.gov/covid-response/grantees
- The <u>payment emplate</u> must be completed and submitted along with the required supporting documentation for each budget category for each payment request. Request missing a complete payment template will be sent back for revision.
- Please ensure each request is submitted under the appropriate file type to ensure it is not returned for revision to include the comment/justification section.
- We encourage grantees to submit one PA for similar requests. Any returns for revision that
 Original 2022 | Version 4.4.23 | grants@opb.georgia.gov

may occur could cause processing delays for all other items submitted under one payment request. Instead, submitting individual payment request for similar budget line items will ensure a more efficient review and payment of allowable activity.

5. What is the process for completing the payment request form?

A detailed video walk through is available under OPB's <u>webinar and tutorials section</u> of the F<u>or Grantees webpage</u>. The <u>GeorgiaGrants portal guide</u> contains step by step text instructions on page 9.

6. When can I submit for reimbursement?

Reimbursement requests may be submitted for review when your post award process is complete. This requires all grantees seeking reimbursement to have signed terms and conditions, a vendor location on file, an approved final budget, and a unique entity identifier that is active at the time of submission for reimbursement.

7. How often can I submit reimbursement requests?

Reimbursements for eligible expenses outlined by the grant program should be submitted each month by the 30th for the preceding month.

8. Costs incurred between March 3, 2021, and award date

SLFRF funds may only be used for costs incurred within a specific time period, beginning March 3, 2021. However, not all grant programs established by OPB under ARPA guidelines are eligible for reimbursement of costs dating back to March 3, 2021. For eligible programs¹, requests for reimbursement for allowable costs dating back to March 3, 2021, should be submitted with the initial payment request, but no later than 90 days from the award date. Any reimbursement requests submitted after the 90- day period for costs incurred between March 3, 2021, and the 90-day reimbursement period for these costs may be rejected by OPB. Any reimbursement requests submitted after the 90-day period for any program costs may be rejected by OPB.

9. What documentation must I provide for a reimbursement request?

Supporting documentation is required for all payment requests and is needed for OPB to ensure compliance with allowable use of funds. Expenses must be necessary, reasonable, allocable, and allowable under the grant agreement. Grantees must maintain file copies of all documentation related to the grant including documents submitted to OPB.

In preparation for submitting payment requests, subrecipients should be prepared to provide

¹ Subrecipients should refer to project period indicated on the terms and conditions agreement.

the following documentation to support each transaction for which you are seeking reimbursement:

- **Procurement policies:** Written policies documenting the means for how goods or services are acquired. Reference 2 CFR § 200.318(a). State agencies should follow Procurements by States under § 200.317.
- Solicitation package: A detailed package meant for distribution to procure for goods or services. Common items found within package include – bid form, qualifications, specifications for requested good or service, evaluation criteria, directions how to deliver bids and due dates.
- **Publication / Advertisements:** Evidence of the publication, advertisement and / or solicitation of bids in the form of website postings, newspaper advertisements, etc.
- **Proposals / Bid packages:** Proposals from all bidders, including qualifications, scope, approach, resumes, pricing schedules and other information submitted by offerors.
- **Bid Evaluations:** Quantitative and / or qualitative evaluations prepared by those charged with reviewing and scoring bid packages received from offerors.
- Contracts and / or Purchase Orders (PO): Terms and conditions of the subrecipient's agreement with each contractor, including schedules, pricing exhibits, amendments and other relevant documentation. Contracts and POs must include CFR *Appendix II* to Part 200.
- Noncompetitive Procurement Justification (Sole Source): To be utilized only when certain
 conditions exist and must include detailed explanations of said conditions, in addition to
 other justifications as outlined in OPB's Sole Source Justification Form. (See 2 CFR §
 200.320(c)).
- Self-certification of Increase to the Micro-purchase Threshold: To be utilized only when certain conditions exist and must include detailed explanations of said conditions. Under some circumstances this threshold may be increased from \$10,000 to \$50,000 if certain conditions are met. (See 2 CFR 200.320(a)(1)(iv)).
- Invoice: Third party statement which lists good delivered or services rendered during the
 performance period. If full value of invoice is not being requested for reimbursement,
 subrecipients should specifically identify line items or portions being requested.
- Payroll Register: A system generated report which indicates personnel salary, wages and
 fringes paid by the entity. Pay period should be visible to ensure within the proper grant
 period. Calculations for partial reimbursement, if not evident on the register, should be
 provided to avoid delays in reimbursement. Timesheets, pay stubs and other evidence

must be made available upon request.

- Proof of Payment: Cancelled checks, bank statements, and / or an ACH authorization / remittance produced by the financial institution. Proof of payment should include contractor / employee name, payment date and amount. In the event a payment includes multiple invoices paid, a pay stub listing out all invoices paid will assist in ensuring tested invoice is included within payment. Evidence of payment is required for ALL transactions sought for reimbursement.
- Proof of Compliance with State Environmental Review Process and Historic Preservation Documents: Where applicable, these documents are required at the time of initial reimbursement request.

Failure to provide the supporting documents at the time of the reimbursement request will result in a return to the subrecipient for insufficient documentation, causing a delay in payment. It is crucial to the payment timeline to submit required documents.

10. What procurement documents are needed specific to each acquisition level (micro, under \$250, over)?

For micro-purchases, documentation evidencing the procurement action is not required. For purchases between the micro-purchase threshold and \$250,000, price or rate quotations must be provided from an adequate number of sources (a minimum of 3, unless otherwise approved by OPB), and a copy of the executed contract with the contractor (including Appendix II) must be provided.

For purchases in excess of \$250,000 the following must be provided; evidence of public advertisement of the solicitation package, a copy of the solicitation package (RFP, RFQ, IFB, ITB, etc.), copies of all bids received, a copy of the bid leveling or analysis performed by the subrecipient, and a copy of the executed contract with the contractor (including Appendix II).

Non-competitive purchases in excess of the micro-purchase threshold are only permitted when specific circumstances outlined in 2 CFR 200.320(c) apply, and must be accompanied by a completed sole source justification form on OPB's standard template found here: Non-Competitive Justification Form

11. When is Appendix II expected to be included in a payment request?

Pursuant to 2 CFR 200.327, all of the non-Federal entity's contracts must contain the applicable provisions described in appendix II to this part. If your payment request contains payments related to contracts, applicable provisions of appendix II should be included in the contract within the payment request.

12. What additional supporting documentation is required for modified reimbursement method payment requests?

In additional to the supporting documentation required for reimbursement requests, Water/Sewer Infrastructure and Broadband Infrastructure grantees must upload proof of payment to each contractor or vendor for the previous reimbursement request. Failure to

provide proof of payment to the contractor or vendor will result in a delay of processing payment requests until proof of payment for the reimbursement is delivered and approved.

Note: Subrecipients will be required to provide evidence of proper procurement of each contractor (even if the work was performed before March 3, 2021) pursuant to the requirements of 2 C.F.R. § 200, which states in 200.318 (i):

"The non-Federal entity must maintain records sufficient to detail the history of procurement. These records will include, but are not necessarily limited to, the following: Rationale for the method of procurement, selection of contract type, contractor selection or rejection, and the basis for the contract price."

13. How do I track my request?

To check the status of your payment request in the portal, go to "My Grants" and select the "Payment Requests" tab. The statuses associated with process are as follows:

- Draft: Payment request has not been submitted
- **Submitted:** Subrecipient has submitted the payment request
- **Review In Progress:** A reviewer is reviewing your documents
- **Decision in Progress:** The request has been approved by the level 1 reviewer
- Approved: The request has been approved by the level 2 reviewer
- Payment In Progress: The request is in progress for payment.
- Payment Complete: The payment has completed
- **Return for Revision:** OPB has returned the payment request back to the subrecipient for revision.
- Rejected: The payment request has been rejected

14. How long do I have to revise a payment request?

Once submitted to OPB, the subrecipient can request a return to revise the request. However, if OPB requires a revision due to insufficient documentation or unallowable expenses, the subrecipient has two weeks to revise and resubmit. After two weeks, the request will be rejected and the subrecipient will need to resubmit the request.

15. How long does the approval process take for payment requests?

The approval process depends on the details included in the supporting documentation attached to the payment request in the portal. For payment requests that are submitted with adequate documentation and justification, OPB does not anticipate the process taking longer than 30 days. Payment requests that do not contain adequate supporting documentation or justification will be returned for revision, causing delays in the payment approval process. Please refer to FAQ 7 under the Payment Request section of this document for further information.

16. When will I receive the payment from my reimbursement request?

Once approved, please allow up to two weeks for the processing of the payment. This time varies from bank account to bank account and can be shorter in some instances. For payments taking longer than two weeks, please ensure that the bank account listed on your vendor management

form is correct. Subrecipients may contact grants@opb.georgia.gov to check the status of payment for requests taking longer than two weeks.

Environmental Review/Historic Preservation

- Are NEPA requirements applicable to State Fiscal Recovery Funds
 No NEPA is not applicable to State Fiscal Recovery Funds.
- 2. Are State Fiscal Recovery Funds subject to environmental policy requirements?

 Yes. Environmental, Uniform Guidance, and Other Generally Applicable Requirements (Final Rule)

Treasury cautions that all projects using SLFRF funds must comply with applicable federal, state, and local law. In the case of capital expenditures in particular, this includes environmental and permitting laws and regulations. Likewise, all capital expenditure projects using the SLFRF funds must be completed in a manner that is technically sound, meaning that it must meet design and construction methods and use materials that are approved, codified, recognized, fall under standard or acceptable levels of practice, or otherwise are determined to be generally acceptable by the design and construction industry. Further, as with all other uses of funds under the SLFRF program, the Uniform Guidance found in 2 C.F.R. § 200 applies to capital expenditures unless stated otherwise. Importantly, this includes 2 C.F.R. § 200 Subpart D on post-federal award requirements, including property standards pertaining to insurance coverage, real property, and equipment; procurement standards; subrecipient monitoring and management; and record retention and access.

3. Does Section 106 of the National Historic Preservation Act (NHPA) apply to projects funded with SLFRF funds? (Updated Treasury FAQ 6.20)

Section 106 of the NHPA does not apply to Treasury's administration of SLFRF funds, including funds expended under the revenue loss, public health and negative economic impacts, and water, sewer, and broadband infrastructure eligible use categories. Projects supported with payments from the funds may still be subject to Section 106 of the NHPA if they involve participation from other federal agencies, including funding from other federal financial assistance programs, or are subject to receipt of approvals from other federal agencies.

Consultation with DCA/Historic Preservation Division is only required if there is additional federal involvement beyond the ARPA SLFRF funding.

4. What are the requirements applicable for environmental review and historic preservation?

The State Environmental Review Process (SERP) under the Environmental Protection Division is applicable to these projects. More information on ARPA State Fiscal Recovery Funds SERP process for water/sewer infrastructure projects can be found here.

It is the responsibility of each Recipient of a broadband infrastructure project awardto consult

with the Georgia Environmental Protective Division regarding the environmental impacts of their project, if any. Additional information on this process can be found in a webinar published under the webinars and tutorial section of the <u>For Grantees website</u>.

It is the responsibility of the subrecipient to consult with the appropriate state office with regards to the project's impact, where applicable, and any necessary environmental review. Please note that consultation with the appropriate office needs to be completed prior to beginning any activities for projects that have not begun. Grantees will be required to submit environmental review documentation prior to any payment request submissions. No costs for construction or installation on projects requiring SERP may be submitted prior to submission of the SERP documentation. Projects may only submit for engineering and material costs prior to the SERP documentation.

5. Will I have to submit documentation resulting from the environmental review process or historic preservation process to the Office of Planning and Budget?

Yes, subrecipients must upload all environmental review documentation in the portal when submitting payment requests. The following documents will be required as uploads under the Environmental Review Process category before any payments will be paid to grantees:

- Cost effectiveness analysis, where applicable
- Environmental Information Document, Categorical Exclusion, Notice of No Significant Impact
 - Categorical exclusions are granted by the state for projects that do not individually or cumulatively have a significant environmental effect on the quality of the human environment.
 - ➤ Notice of No Significant Impact
 - ➤ The entire SERP is outlined on EPD's website here for the issuance of a CE or NONSI. Please note that while the EIS process has not been included here and is less common than CEs and NONSIs, it remains a possible outcome.
- DCA/Historic Preservation Division's response letter to the project with regard to NHPA Section 106, where applicable (only applicable for projects with participation from other federal agencies where NHPA Section 106 applies)

Reporting

1. What reporting is required?

Grantees must complete the mandatory reporting survey for the following quarters to fulfill the reporting requirements placed upon the State of Georgia by the United States Department of the Treasury. Awardees should prepare these reports after signing the terms and conditions agreement to ensure the information is available for timely reporting by the 15th of each month following each quarter.

Quarter 1: January-March (Due April 15th)
Quarter 2: April-June (Due June 15th)

Quarter 3: July-September (Due October 15th) **Quarter 4**: October-December (Due January 15th)

It is the subrecipient's responsibility to submit accurate and timely reports. Subrecipients who coordinate with contractors or subawards for reporting must establish a regular reporting framework to ensure the information is regularly available to the subrecipient for reporting purposes. It is crucial that your account contacts remain up to date to ensure that the reports are sent to the appropriate authorized representative. You may update an authorized user within the organizational profile in Georgia Grants or you may fill out this form. Additionally, we encourage all subrecipients to work with your Information Technology (IT) department to whitelist eqopb.georgia.gov and grantcare_mgr@opb.georgia.gov email addresses. Please note, emails may come from our third-party auditor as well.

2. If my Point of contact (POC) on the Grant Care portal is outdated and the new primary role has no access to the quarterly reporting form, how do I request a recovery email?

The primary POC listed on your award will also be your reporting contact. Because the two web-based platforms used for grant management and reporting are completely separate, we request that grantees keep their portal accounts up to date with Primary Point of Contact information. Please note that once those updates are made in the portal, they are not automatically and instantly updated in the Apply platform. Those changes are made by OPB staff members so if you have any updates to contacts and have not changed your reporting contact, you may email it to grants@opb.Georgia.gov.

If this contact is no longer valid or you wish to change this, there are two ways for you to update this:

- Users with a GeorgiaGrants portal account can modify users within the portal.
 Please see page 30 of the portal guide for detailed instructions.
- If your organization needs to designate an authorized user and you do not have an existing user in the system, you can complete our Authorized User Designation Form located on our For Grantees website.

3. Are there any extensions offered on filling out the survey?

Failure to complete the required survey by the deadline will result in your account being placed in "non-compliance" status and will interrupt service to your account. During a period of non-compliance, you will be unable to receive reimbursements for any pending or future payment requests until the survey is complete. Once the survey is complete, access to the Grants Portal will be restored. However, OPB will note each time your organization is placed in

"non-compliance" status, and repeated failure to comply with this requirement may result in further enforcement actions for non-compliance by OPB.

4. Where can I find technical assistance or training on quarterly reporting?

Grantees can email <u>grants@opb.georgia.gov</u> to schedule technical assistance at any time. Additionally, training webinars for quarterly reporting can be found <u>here.</u>

Miscellaneous

1. What is the identifying number for SEFA purposes?

The federal award number will be used to identify the grant. For State Fiscal Recovery Funds, this number is SLT-1189.

2. What is the CFDA for State Fiscal Recovery Funds?

21.027

3. I have received a notification that I was awarded. What happens next?

OPB's post-award process is outlined on the *For Grantees* webpage. This process includes but is not limited to the following steps:

- Sign terms and conditions grant agreement.
- Register as a vendor with the state or validate existing bank account if already registered
 Please note that your vendor forms must be processed, and a number and location returned to OPB after submitting them. This process takes approximately 4-6 weeks.
- All awards made under a competitive application process must submit a final budget for approval. Other award budgets or project proposals vary per program

Awardees can find out more about the post award process by visiting the For Grantees website.

4. How long do grantees have to use their awarded funds?

While under the SLFRF program, recipients (the state of Georgia) must obligate all funds by December 31, 2024, and expend funds by December 31, 2026, (subawards made), the project period for your specific award will be outlined in your terms and conditions agreement. Each project period will vary per grant program. Please check your terms and conditions agreement for the program dates or contact our office at grants@opb.georgia.gov.

5. What is the timeframe for award acceptance for State Fiscal Recovery Funds?

All grantees will have 60 days to sign the terms and conditions grant agreement for their award. After 60 days, the agreement expires. All awards that require a final budget submission should submit the budget to OPB for approval within 90 days of signing terms and conditions. .

6. How do I ensure that the terms and conditions agreement for my award is sent to the correct point of contact?

An agreement outlining the terms of your award called the Terms and Conditions will be sent to the authorized official designated by your organization or listed on your application in the weeks following theaward announcement. The terms and conditions email will come from adobesign@adobesign.com. Please do not forward this email as it will not capture the signature correctly. To delegate the terms and conditions to the appropriate user, please refer to our video on how to delegate the agreement here.

Please note that this email tends to get caught in spam filters so please search your inbox for the echo sign email address and reach out to us at grants@opb.georgia.gov if you have any questions on receiving the terms and conditions agreement.

7. My award is not showing up in the portal.

If your award is not showing up in the portal, please ensure you have signed the terms and conditions, have registered as a vendor with the State, and have submitted an approved final budget. Our post-award steps can be on our <u>For Grantees website</u>.

8. How do I update the point of contact for my award?

Users with a GeorgiaGrants portal account can modify users within the portal. Please see page 30 of the portal guide for detailed instructions.

If your Organization needs to designate an authorized user and you do not have an existing user in the system, you can complete our Authorized User Designation Form located on our For Grantees website.

9. Are match funds subject to the restrictions of the Interim Final Rule or Final Rule?

Match funding is subject to whatever separate terms it was received under and is not subject to the restrictions of either the Interim Final Rule or the Final Rule.

10. Can a subrecipient request a waiver to the pass-through entity, the Office of Planning and Budget, for 2 C.F.R. § 200 Subpart D, Competitive Procurement?

Under the assistance listing for Coronavirus State and Fiscal Recovery Funds, Treasury has excluded 2 C.F.R. § 200.320(c)(4) (noncompetitive procurement) that would otherwise allow the federal awarding agency or pass-through entity to authorize a noncompetitive procurement in response to a written request from the non-Federal entity.

"For 2 C.F.R. § 200, Subpart D, the following provisions do not apply to the SLFRF program: C.F.R. § 200.305 (b)(8) and (9) (Federal Payment); 2 C.F.R. § 200.308 (revision of budget or program plan); 2 C.F.R. § 200.309 (modifications to period of performance); and 2 C.F.R. § 200.320(c)(4) (noncompetitive procurement)"

11. Does the Davis Bacon Prevailing Wage requirement apply to projects funded with State Fiscal Recovery Funds?

The U.S. Department of the Treasury includes the following Davis Bacon Act and labor related requirements in its Compliance and Reporting Guidance to non-Federal entities. The information below is an extraction only. The full Compliance and Reporting Guidance can be found here: SLFRF-Compliance-and-Reporting-Guidance. Please note that Davis Bacon requirements for other ARPA programs such as Capital Projects Funds differ with regard to the thresholds. Please consult your award requirements for projects outside of State Fiscal Recovery Funds for specific program requirements.

"For projects over \$10 million (based on expected total cost): A recipient may provide a certification that, for the relevant project, all laborers and mechanics employed by contractors and subcontractors in the performance of such project are paid wages at rates not less than those prevailing, as determined by the U.S. Secretary of Labor in accordance with subchapter IV of Chapter 31 of Title 40, United States Code (commonly known as the "Davis-Bacon Act"), for the corresponding classes of laborers and mechanics employed on projects of a character similar to the contract work in the civil subdivision of the State (or the District of Columbia) in which the work is to be performed, or by the appropriate State entity pursuant to a corollary State prevailing- wage-in-construction law (commonly known as "baby Davis- Bacon Acts"). If such certification is not provided, a recipient must provide a project employment and local impact report detailing:

- The number of employees of contractors and sub-contractors working on the project;
- The number of employees on the project hired directly and hired through a third party;
- The wages and benefits of workers on the project by classification; and
- Whether those wages are at rates less than those prevailing. Recipients must maintain sufficient records to substantiate this information upon request."

To this end, subrecipients have two options for the quarterly reporting to comply with this requirement:

- Certify compliance with Davis Bacon and implement processes and controls to collect required payroll records and contractor / subcontractor certifications during the project; or
- Provide a Project Employment and Local Impact Report.

¹ Modified reimbursement method is applicable only to water/sewer and broadband infrastructure projects. All other awards will be reimbursement based.

Application: 000000278

Sara Kaminski - skaminski@negrc.org Improving Neighborhood Outcomes in Disproportionally Impacted Communities

Summary

ID: 0000000278

Last submitted: Nov 18 2022 05:00 PM (EST)

Application

Completed - Nov 18 2022

Application

Organization Information

Organization Information

Organization Name:

City of Oxford

Address:

Street:	110 West Clark Street
City:	Oxford
State:	Georgia
Zip Code:	30054
County	Newton County

Organization Website:

https://www.oxfordgeorgia.org/

Application Contact Person:

Full Name:	Bill Andrew
Title:	City Manager
Email:	bandrew@oxfordgeorgia.org
Phone:	770-786-7004

Organization Authorized Representative:

(person with authority to execute grant agreement)

Same as above	×
Full Name:	David Eady
Title:	Mayor
Email:	dseady@oxfordgeorgia.org
Phone:	770-786-7004

Organization's SAMS Number/ Unique Entity Identifier (UEI):

UAJKJ2HXJAV6

SAM.gov expiration date:

Jun 29 2023

Please enter the Tax Identification Number (TIN)/ Employer Identification Number (EIN)			
586003077			
How many years has the organization conducted the program for which it is requesting funding?			
0			
What percentage of the organization's budget is grant funded?			
60			
Project Information			
Project Information			
Which project type best describes your project?			
Development of or improvements/maintenance to parks or recreational facilities in Qualified Census Tracts in Georgia.			
Zip Code Location of project performance			
Enter zip code of primary project location			
30054			

What is the QCT of the proposed project area?

Applicants must use the Georgia QCT Tract Dashboard here to verify that the project proposed resides within a QCT in the state. Applications received that are not within a QCT will not be eligible for review.

QCT Verification Steps

- 1. Go to the QCT Dashboard
- 2. Select County Name, hit apply
- 3. Select Zip Code, hit apply
- 4. Zoom in to view the QCT by street level to see if the proposed address falls within the QCT

5. Click Home to reset your map view if you want to start over
1004
Zip codes for the target neighborhood/project boundaries, population of the target area. Please separate each zip code with a comma.
30054
Dollar amount of ARPA grant funds requested
\$ 2000000

How many program staff persons are dedicated to this project?

Is this project new or a continuation of an existing project?

0

New project

Administration) dedicated to this grant?
Yes
Has the organization secured funding for administrative staff for this project?
Yes
How does your organization intend to sustain this program/project after initial grant funds expire?
The City of Oxford will bear responsibility for sustaining, maintaining, and management of current and future trails within city limits. Maintenance and management of City Trails will fall upon multiple city departments.
Proposal Narrative Proposal Narrative
Proposal Narrative
Proposal Narrative Proposal Title:
Proposal Narrative Proposal Title: Please input the title of your project
Proposal Narrative Proposal Title: Please input the title of your project
Proposal Narrative Proposal Title: Please input the title of your project Soule Street Multi-Use Trail

Does the organization have administrative staff (ie. Accountants, Executive Director, Grant

Anticipated Completion Date: (Please note that	t projects that will	extend beyond	the program
deadline will not be considered for funding)			

May 31 2026

Proposal Summary

A proposal summary (no more than 400 words) summarizing the proposed project including the purpose of the project, primary activities, expected outcomes, the service area, intended beneficiaries. This summary should be written in the third person and will be made publicly available on the OPB website if the project is awarded.

The Soule Street Multi-Use Trail project will be a 10-foot-wide trail in Oxford, Georgia that will span approximately 4,670 ft along the southside of Soule Street from Hull Street to Oxford city limits at Dried Indian Creek. This proposed trail will become an additional component of the City of Oxford's growing trail network to encourage passive recreation in the city and providing safe and accessible non-motorized transportation options. The Soule Street Multi-use Trail will connect the existing Turkey Creek Trail located in the western portion of the city to the planned East Oxford Trail along Dried Indian Creek. It will also provide a connection to existing and planned sidewalks and bike lanes, and in the future, it will connect to facilities including the Palmer Stone Elementary School and a future park in east Oxford.

The trail will not only provide a recreational facility for people in a disadvantaged neighborhood but will also improve connectivity between west and east Oxford. The multi-use trail will accommodate pedestrian, bicycle, and other forms of non-motorized traffic and will serve as a needed means of alternative transportation for the local community. The trail will also improve the connection between the local community to existing and planned recreational facilities. The trail will eventually connect to the Covington Family YMCA Outdoor Center and the Flint Hill Elementary School City of Oxford via a northward extension of the East Oxford Trail along Dried Indian Creek. The proposed trail will also connect to other trails in Newton County, including the Cricket Frog Trail and the Yellow River Trail System.

The Georgia Department of Transportation's (GDOT) 2016 Economic Impact Study on the Firefly Trail, another trail system in Northeast Georgia, projected that the Firefly Trail will generate \$1.33 in economic benefits and \$3 in health benefits per \$1 spent on construction. If similar results are achieved, the Soule Street Trail will generate \$14.36 M in annual benefits, including \$4.41 in economic benefits and \$9.95 M in health benefits for the local community.

Description of the Issue

All Categories:

- Describe the type of proposed neighborhood feature to promote improved health and safety outcomes.
- Describe and quantify the types of resources and features of or on the property
- Describe the current uses (if any) or disposition of the property to be acquired or developed, if uses
 will need to be discontinued, or the site rehabilitated. If there are any existing non-outdoor
 recreation or other non-public uses that are intended to continue on the property on an interim or
 permanent basis and/or proposed in the future, these should be explained.
- Describe constraints of the property (e.g., existing development; easements, rights-of-way, above ground/underground utilities; etc.).
- Applicants requesting funds for increased repair or maintenance needs to respond to significantly
 greater use of public facilities during the pandemic must describe the significant increase in use of
 the facility to be repaired or maintained with requested funds.

The proposed multi-use trail will promote improved health and safety for non-motorized transportation by providing a safe, off-street path. The site area consists of residential areas as well as the Palmer Stone Elementary School, which is located adjacent to Highway 81. Currently, the site does not include sidewalks in most areas, making it necessary for pedestrians or bicyclists to use the side of the road. The only existing sidewalks in the area are along Highway 81, which is a busy state highway corridor that, on average, has over 10,000 vehicle trips per day.

The trail will be built on the south side of Soule Street within the right of way, and there will be no need for property acquisition to complete the project. The city will need to coordinate will Palmer Stone Elementary School as one of the parking lots goes right up to the road and will need to be modified or removed. The trail will also go over two creeks, Turkey Creek, and Dried Indian Creek, which have culverts that will either need to be replaced or upgraded to accommodate the trail. Stormwater drainage will also need to be addressed.

Description of the Issue

Development Only:

Describe the planned physical improvements and/or facilities, and the reason(s) such development is needed. Explain whether the work involves new development or rehabilitation or replacement of existing recreation facilities.

The trail will be a new development. It will be a 10-foot-wide multi-use trail spanning 4,670 feet from Hull Street to Oxford city limits at Dried Indian Creek on the south side of Soule Street. The city has seen an increased use of outdoor facilities due to COVID that have continued. Additionally, the Georgia Office of Planning and Budgeting projects that Newton County's population will grow 34% by 2040. These changes necessitate an expansion of the city's trail network to ensure safe pedestrian and bicycle travel and to improve connectivity to existing and planned recreation facilities.

Description of the Issue

Combination Projects:

If your project does not propose acquisition, please enter "N/A" in the box below and continue to the next section.

Development:

• Describe the planned physical improvements and/or facilities, and the reason(s) such development is needed. Explain whether the work involves new development or rehabilitation or replacement of existing recreation facilities.

Acquisition:

- Provide a description of the property (including the current ownership) and an explanation of the need for its acquisition.
- State whether the acquisition would create a new public park/recreation area or if it will expand an existing site, and if so, by how much.
- Describe the plans for developing the property for recreation purposes after acquisition and the timeframe for the start and completion of development and when it will be open for public use.
- Describe the status of the acquisition, including negotiations with the landowner and development of due diligence materials such as title work and appraisal.

B 1	/ A	
N	/Δ	
1.4	/ _	

Project Design and Implementation

Provide a description of the proposed activities and how the activities will engage with the community and any community partners that will be involved, if applicable. Applicants should identify the program objectives and ensure each objective is measurable and identify strategies to achieve the objectives.

Applicant must describe how the organization will ensure project completion by October 31, 2026,

Additionally, applicants must include a comprehensive timeline (as an attachment in the supporting documentation section) that identifies milestones, the funding source for each milestone, numerically lists deliverables, and indicates who is responsible for each activity.

The proposed project will include the construction of 4,670 linear feet of a 10-foot-wide multiuse trail to accommodate non-motorized modes of traffic. The primary trail usage will include walking and bicycling but also includes activities such as skateboarding or roller skating. With the placement of the trail, it will connect west and east Oxford, improving the connectivity of the city and the local community.

The trail project will kick-off in February of 2023. The planning and engineering period will be from March 2023 to March 2024. Bidding for the project will be in March 2024. Then Construction will be from April 2024 to May 2026.

Capabilities and Competencies

Applicants should demonstrate their capabilities to implement the project and the competencies of the staff assigned to the project to include the financial management of funding. The applicant should detail the level of support for the project, as well as the expertise of the individual(s) who will be responsible for managing the project. Applicants should also demonstrate their experiencing managing projects with federal funding.

Bill Andrew is the City Manager for Oxford and has experience with Federal Grants:

As City Manager of Oxford, GA:

- Managing the award and expenditure of a \$900,000 Congressional Earmark for a transportation project.
- Managing the award and expenditure of a \$750,000 Community Development Block Grant for the installation of a water main.

As Resources Development Manager for Hall County, Georgia:

- Developed Hall County Housing Team to work with Georgia Initiative for Community Housing
- Created successful \$627,000 Transportation Enhancement Grant Application
- Instrumental in SAFETEALU funding with \$19.4M in High Priority Project funds for Hall County
- Generated the designation of Hall County's first Urban Redevelopment Area, lead to acquisition of \$800,000 in CDBG funds combined with \$300,000 in County funds for neighborhood revitalization

As Grants Manager for Hall County, Georgia:

- Directed acquisition of a \$500,000 Award-Winning EPA Wetlands Protection Development Grant
- Over four years managed the acquisition and expenditure of \$900,000+/- CHIP funds for down-payment assistance, credit counseling, and home repairs for low- income citizens in Hall County
- Wrote the Phase I application for \$17 million sewer funds and completed the application for \$3 million in water funds from the Georgia Environmental Facilities Authority

Plan for Collecting the Data Required

Applicants should describe the process for measuring project performance, identify who will collect the data, who is responsible for performance measurement, and how the information will be used to guide and assess the program. Successful applicants will demonstrate understanding of performance data to be collected and reported.

For each project goal, applicants should identify the criteria that will determine how and if the objectives have been successfully met and one or more specific measurable outcome(s) and the data sources that will be used to determine whether the outcome was accomplished.

As this is a new development project for a trail, performance data does not seem applicable in this situation. However, if data is required traffic counters provided by the City of Oxford's Police Department will be used to monitor traffic on the trail. These number can be reported on a quarterly or annually basis. These numbers can quantify the utilization of the trail.

Budget

Applicants should submit a budget that is complete, reasonable, cost effective, and is an allowable use of the funding under the chosen category.

The budget must be based on quoted estimates and calculations, not rounded guestimates. (All budget totals will require validation based on the calculation provided in the uploaded version so please ensure that you retain the documentation for the basis of all calculations in the requested budget.

Budget Category	Amount
1. Personnel	\$X
2. Fringe	\$X
3. Travel	\$X
4. Equipment	\$X
5. Supplies	\$X
6. Contracts/Consultants/Subawards	\$X
7. Other	\$X
Total	\$X

Note: The application will also require a detailed budget breakdown using our detailed budget worksheet. Please download the detailed budget worksheet here and upload in the document section of the application. Instructions for the detailed budget worksheet can be found here: https://opb.georgia.gov/document/document/budget-worksheet/download.

Please complete each budget line item below, where applicable.

Personnel

0

Fringe	
0	
Travel	
0	
Equipment	
0	
Supplies	
0	
Contracts/Consultants/Subawards	
3315397.90	
Other	
0	
Budget Total	
3315397.9	
Budget Narrative A	

A Budget narrative that explains the estimated costs by line item or category in the budget. Budget narratives should explain how the costs associated with each line item or category relate to the implementation of the project as outlined in the proposal being submitted. Budget narratives must explain how the costs associated with each line item or category relate to the implementation of the project as outlined in the proposal being submitted. If your proposal contains multiple projects or sub-awards, you can provide a breakdown per project as well in your budget narrative. Budget narratives must respond to the following: Provide a description of the position, equipment, supply, travel, etc. requested on each line and how it is related to carrying out the objectives and goals of the project. Your narrative must provide granular detail on what the proposal will fund and how it aligns to your project. (Minimum 250 words, Maximum 500 words)

Funding for this project will only include the Contracts/Consultants/Subawards category. Due to the large number of budget line items, they budget was split into subcategories for the Budget Narrative to stay within the 500 maximum word limit.

Clearing & Grading: \$300,000.00 The cost to grade the southside of Soule Street to prepare the site for the construction of the multi-use trail. Areas of the site have varying elevations and slopes that requires grading before the trail can be paved for the trail to be ADA compliant.

Demolition: \$170,025.00 This includes the removal of vegetation, existing pavement, guardrails, and other elements that would impede the construction of the trail. As the trail is next to a road there are several driveways that would need to be removed and later repaved with curb cuts for the trail.

Erosion Control Items: \$71,642.00 This includes the cost of items that would need to control erosion and runoff during construction. The cost includes water quality monitoring, sampling, and inspections.

Aggregate, Concrete, & Asphalt Items: \$423,750.00 This includes the cost of material needed to build the physical trail. This includes the cost to rebuild the areas in which driveways are to be removed and replaced with curb cuts.

Retaining Wall Items: \$552,250.00 The retaining will be needed to maintain soil erosion and runoff after construction.

Storm Drainage Items: \$151,250.00 The trail will go over existing culverts, so storm drainage items are required to ensure proper drainage. This is to safeguard the road, trail, or nearby homes and driveways against flash flooding or standing water after the construction of the trail.

Signing & Marking Items: \$26,982.00 Proper signage is required for the trail. This also includes signage and markings that will need to be replaced at the nearby school as the parking lot will need to be

modified to accommodate the trail.

Landscape Items: \$254,799.44 The cost for trees, shrubs, groundcover, stream restoration, and other landscaping elements. This is needed to improve erosion and runoff control. Trees and other landscaping will used to separate users the road and to improve privacy for the homes next to the trail.

Site Furnishings: \$50,500.00 These include items that enhance the recreational function of the multi-use trail. This includes benches, bike backs, bollards, and waste receptacles.

Relocation, Reset and Adjust Items (\$145,300.00 Several items on the site will need to be relocated, reset, or adjusted to accommodate the trail. This includes pedestrian signals, fences, and utility poles. Miscellaneous Items: \$1,169,149.47This includes items that a required for constructions but are not strictly part of construction. This includes soft costs including geotechnical report, material testing, traffic control, construction, mobilizations, engineering, permitting, and fees.

Budget Narrative B

In addition to the narrative response to your budget categories for personnel, fringe, travel, equipment, supplies, contracts/consultants/subawards, and other, please provide costs and a narrative breakdown for the categories below in the order below, where applicable.

Land and Structures: \$X , detailed explanation of the costs associated with each line item or category relate to the implementation of the project as outlined in the proposal being submitted

Architectural and Engineering Fees: \$X, detailed explanation of the costs associated with each line item or category relate to the implementation of the project as outlined in the proposal being submitted

Site Work: \$X, detailed explanation of the costs associated with each line item or category relate to the implementation of the project as outlined in the proposal being submitted

<u>Demolition and Removal:</u> \$X, detailed explanation of the costs associated with each line item or category relate to the implementation of the project as outlined in the proposal being submitted

Construction: \$X, detailed explanation of the costs associated with each line item or category relate to the implementation of the project as outlined in the proposal being submitted

(Minimum 250 words, Maximum 500 words)

Land and Structures: \$1,008,549.44

This includes the cost for landscaping, site furnishings, retaining walls, and stormwater drainage. The

landscaping elements are used for erosion and runoff control, along with creating a buffer between the road and private property. The site furnishings are for the recreational function of the multi-use trail. The retaining walls and stormwater drainage ensure the trail and surround areas will not be prone to flooding.

Architectural and Engineering Fees: \$342,899.78

This includes the various cost and fees for engineering.

Site Work: \$371,642.00

The cost to grade the southside of Soule Street to prepare the site for the construction of the multi-use trail. Areas of the site have varying elevations and slopes that requires grading before the trail can be paved for the trail to be ADA compliant. It also includes the cost of erosion control items, during construction.

Demolition and Removal: \$170,025.00

This includes the removal of vegetation, existing pavement, guardrails, and other elements that would impede the construction of the trail. As the trail is next to a road there are several driveways that would need to be removed and later repaved with curb cuts for the trail.

Construction: \$1,422,281.69

Construction cost includes the cost of the building the trail, signage and markings, and the removing, reposting, and adjusting of utility posts and other elements. It includes everything that will need to be added for the trail to be functional at the site. Along with fees and estimates that are required for construction such as permitting and right-of-way/easements.

Match Funds

Applicants plan for leveraging funds, if any, from other sources to maximize impact. Please include details regarding the total project costs if match is a part of the proposal, the amount of match, and how match funds will be used and a breakdown of grant funds to be used versus total project costs. *If no match is provided, please enter \$0.*

Example:

OPB Grant Request: \$2,000,000

Local Match: \$1,000,000

Total Project Costs: \$3,000,000

Explanation: Local match will be made up of \$1,000,000 funds from the city's general fund.

OPB Grant Request: \$2,000,000

Local Match: \$1,315,397.90

Total Project Cost: \$3,315,397.90

Explanation: Local match will be made up of \$1,315,397.90 funds from the city's general fund.

Signature

General expectations include but are not limited to understanding and following the rules and regulations outlined for CSFRF in:

- Department of US Treasury Final Rule;
- Department of US Treasury Final Rule FAQs;
- Policy Requirements including 2CFR 200;
- OPB's Program, Reporting, and Compliance Requirements as well as the Terms & Conditions
 Agreement for the respective grant award; and
- The grantee's own organizational policies and procedures.

Additionally, as a grantee, you are required to:

- Fulfill the project expectations of your award;
- Ensure financial and performance benchmarks are met; and
- Strictly adhere to your project's objective, budget, and timeline.

By submitting this application, I understand that I am submitting a proposal for a grant that is structured as a reimbursement method of payment. Additionally, I attest that I understand the responsibility to comply with applicable state, local, and federal policy requirements including 2 CFR 200 subpart D competitive procurement requirements.

Please click below to sign.



Tool for Assessing Risk

Completed - Nov 18 2022

Please download, complete, and upload the tool for assessing risk found here. (https://opb.georgia.gov/document/document/tool-assessing-risk/download)

Please ensure that you upload a completed version.

RSM ARPA Subrecipient Questionnaire

Filename: RSM ARPA Subrecipient Questionnair 0XZoLxi.pdf Size: 222.0 kB

SAM.gov/UEI

Completed - Nov 18 2022

Please upload a screenshot (or pdf file using print to pdf) of your SAM.gov registration with UEI. All applicants are required to be registered in <u>SAM.gov</u> at the time of application.

Registered Organizations

If your organization is currently registered in SAM.gov with either an active or inactive registration, you have already been assigned a UEI. Your UEI is viewable on your entity's registration record in <u>SAM.gov</u>. To learn how to view your UEI, see this guide: <u>How can I view my Unique Entity ID?</u>.

Create a New Registration

If you are not registered in <u>SAM.gov</u>, create a new registration by clicking on the "Get Started" link under the "Register Your Entity..." heading in SAM.gov. Grantees, and other entities wanting to do business with the Office of Planning and Budget (e.g., entities applying for a grant or receiving an award), that are not already registered in SAM.gov must complete the "Register Entity" registration option and NOT the "Get a Unique Entity ID" option. The "Get a Unique Entity ID" option, which is not a full registration, is only available to entities for reporting purposes. Failing to complete the "Register Entity" option may result in an incomplete grant application, loss of funding, loss of applicant eligibility, and/or delays in receiving a grant award.

SAMRegistration

Filename: SAMRegistration.EntityInformation- bTanU8I.pdf Size: 70.8 kB

Budget Detail Worksheet

Completed - Nov 18 2022

Applicants must download the Detailed Budget Worksheet template here:

https://opb.georgia.gov/document/document/budget-worksheet/download and upload the completed worksheet before submitting the application

Instructions for the template can be found here:

https://opb.georgia.gov/document/document/budget-worksheet-example-infrastructure-or-capital-projects/download.

Budget

Filename: Budget_lltIW6m.xlsx Size: 37.2 kB

Financials

Completed - Nov 18 2022

Please upload your most recent External Audit or Financial Report (ACFR, audit opinion, and management letter)

City of Oxford, Georgia 2021 GAS Report

Filename: City_of_Oxford_Georgia_2021_GAS_Report.pdf Size: 320.2 kB

City of Oxford, Georgia 2021 Annual Financial Report

Filename: City_of_Oxford_Georgia_2021_Annual_NdvC4BH.pdf Size: 907.6 kB

Project Timeline

Completed - Nov 18 2022

Please upload a comprehensive timeline that identifies milestones, the funding source for each milestone, numerically lists deliverables, and indicates who is responsible for each activity.

Project Schedule

Filename: Project_Schedule_eWQDOJu.pdf Size: 47.0 kB

Letters of Support

Completed - Nov 18 2022

Letters of support must be submitted at the time of your application. Letters received by mail, email, or any other method other than as an upload to your application will not be accepted or reviewed.

McQuaide Support Letter

Filename: McQuaide_Support_Letter.pdf Size: 36.3 kB

J

Filename: J.Windham_Support.Ltr.pdf Size: 37.8 kB

Letter of support_Hage

Filename: Letter_of_support_Hage.pdf Size: 39.0 kB

Emory

Filename: Emory.Support.Ltr111522.pdf Size: 173.9 kB

 $\mathbf{O}\mathbf{x}$

Filename: Ox.PD_Support.Ltr.pdf Size: 189.1 kB

Newton Trails Support Ltr

Filename: Newton_Trails_Support_Ltr.pdf Size: 65.7 kB

Project Images and Photos

Completed - Nov 18 2022

Photos should show current site conditions, immediate needs, surrounding environment, and planned areas of work.

Oxford INODIC2022 Photos

Filename: Oxford INODIC2022 Photos.pdf Size: 52.0 MB

Plan or Sketch of the Site Features and Improvements

Completed - Nov 18 2022

Please upload plans or sketch of site features and improvements Identifying the location of planned recreational improvements or other features such as where the public will access the site, parking, etc. This may include a plan layout or design from a qualified architectural or design professional.

SOULE ST TRAIL ENLARGEMENT MAP 11x17



Filename: SOULE ST TRAIL ENLARGEMENT MAP 11x17.jpg Size: 3.2 MB

Recreation Area Map

 $\textbf{Completed} \cdot Nov~18~2022$

Please upload a map showing the location of the project and the surrounding vicinity within the QCT.

2022 11 18-SOULE ST TRAIL Location Map 8

Filename: 2022_11_18-SOULE_ST_TRAIL_Location_grIpS00.pdf Size: 1.1 MB

Names of the qualified firms

Completed - Nov 18 2022

Please upload a word document or pdf with the names of the qualified firms the applicant intends to use, has used in the past, or has partnered together on for the project (General Contractors, maintenance contractors, fixture and equipment suppliers or firms, design and engineering firms, etc.)

If you have not bid any engineering or any phase of the project, please indicate as such and provide information on the factors that you will consider for evaluations of proposals under <u>2 CFR 200</u> competitive procurement guidelines.

Names of Qualifed firms

Filename: Names of Qualifed firms.docx Size: 15.4 kB

Consolidated Application PDF- OPB OFFICIAL USE ONLY

Incomplete

This section is for official OPB use only. Applicants should proceed without action here.





TOOL FOR ASSESSING PROJECT RISK AMERICAN RESCUE PLAN ACT (ARPA) FUNDS

<u>Applicability</u>: This tool is applicable to assessing risk of proposed American Rescue Plan Act (ARPA) projects granted by the State of Georgia Governor's Office of Planning and Budget.

Organization Name:	City of Oxford		
Amount of Requested Funding:	\$2,000,000.00		
Organization Primary Contact Information (Name, email, phone)	Bill Andrew, City Manager - bandrew@oxfordgeorgia.org - (770) 786-7004		
Date:	November 17, 2022	Monitor: FOR STATE USE	

QU	JESTION	RESPONSE
1.	Has the organization been subjected to an audit of its financial statements in the past 3 years?	No.
	If so, please attach your latest Annual Comprehensive Financial Report (ACFR), and a copy of the Certfied Public Accountant's audit opinion. If management letter comments were issued, please attach the management letter, and / or describe the current status of observations and findings included therein.	
2.	Has the organization been subjected to audits or monitoring by any agencies, departments, or divisions of the Federal government in the past 3 years. If so, please provide the following information: • Name of the Federal agency, department, or division • General description of how the funds were used • Summary or report of findings or observations identified by Federal monitors / auditors	No.
3.	 Has the organization been subjected to a Single Audit of its federally funded activity in the past 3 years? If so, please provide the following information: What time period was covered by the latest audit? Who was the auditor? Where management letter comments issued? If so, please attach the management letter, and / or describe the observations and findings included therein Were any questioned costs identified? If so, please describe. 	No.
4.	If this project is being funded by multiple sources, in addition to the Governor's Office of Planning and Budget's ARPA award, please provide the funding sources and amounts.	\$1,315,397.90 the Oxford Capital Improvement Fund
5.	Does the organization have documented policies and procedures related to procurement of contractors and payment of expenditures? If so, please provide a copy, or link thereto. Have these policies and procedures been mapped by the subrecipient to conform to 2 CFR 200 guidance?	Please see attached Oxford Purchasing Policy. Any lack of conformity with 2 CFR 200 will be ameliorated before receipt of funds.



TOOL FOR MONITORING SUBRECIPIENT(S) OF AMERICAN RESCUE PLAN ACT (ARPA) FUNDS



6.	Please use the following options to describe the organization's processing environment for the procurement of contractors to be paid for with ARPA funds: • Manual – process is managed largely with paper forms, paper proposal submissions, and through handwritten evaluations and approvals • Electronic – use of electronic solicitation and procurement systems and/or websites, including application-based workflow approval of contracts and purchase orders • Partially Electronic – a combination of the above, i.e., paper proposals and/or approvals with electronic document retention, etc. Please describe.	Manual
7.	Please identify key technology applications that are used in the procurement of contractors to be paid with ARPA funds. (Advertisement, document control, proposal submission, etc.)	Georgia Procurement Registry.
8.	Have procurement activities already occurred for contractors that the organization intends to pay with ARPA funds? If so, please provide a listing of all commitments made to date, including the contractor's name, date, and contract / PO value.	No.
9.	Please use the following options to describe the organization's processing environment for the <u>payment</u> of contractors with ARPA funds: • Manual - paper invoices, emailed invoices, and handwritten reviews and approvals • Electronic – web-based contractor requests for payment, use of electronic workflow approval for payments • Partially Electronic – a combination of the above, please describe	Manual
10.	Please identify the primary technology applications used in the payment of contractors with ARPA funds.	Harris/CSI Accounting Plus
11.	Have payments already been made to contractors that the subrecipient intends to reimburse through ARPA funds? If so, please provide a listing of all payments made to date, including the contractor's name, date, and payment amount.	No.
12.	Has the organization identified any incidents of fraud, and / or litigation activity specifically related to the project being funded by ARPA? If so, please describe.	No.



CITY OF OXFORD

Unique Entity ID CAGE / NCAGE Purpose of Registration

UAJKJ2HXJAV6 5EQJ3 Federal Assistance Awards Only

Registration StatusExpiration DateActive RegistrationJun 29, 2023Physical AddressMailing Address110 W Clark ST110 W Clark STOxford, Georgia 30054-2274Oxford, Georgia 30054

Indicat Orace

United States United States

Business Information

Doing Business as Division Name Division Number

 (blank)
 (blank)
 (blank)

 Congressional District
 State / Country of Incorporation
 URL

Georgia 04 (blank) / (blank) https://www.oxfordgeorgia.org/

Registration Dates

Activation Date Submission Date Initial Registration Date

Jul 8, 2022 Jun 29, 2022 Apr 16, 2009

Entity Dates

Entity Start Date Fiscal Year End Close Date

Jan 1, 1839 Jun 30

Immediate Owner

CAGE Legal Business Name

(blank) (blank)

Highest Level Owner

CAGE Legal Business Name

(blank) (blank)

Executive Compensation

Registrants in the System for Award Management (SAM) respond to the Executive Compensation questions in accordance with Section 6202 of P.L. 110-252, amending the Federal Funding Accountability and Transparency Act (P.L. 109-282). This information is not displayed in SAM. It is sent to USAspending.gov for display in association with an eligible award. Maintaining an active registration in SAM demonstrates the registrant responded to the questions.

Proceedings Questions

Registrants in the System for Award Management (SAM) respond to proceedings questions in accordance with FAR 52.209-7, FAR 52.209-9, or 2.C.F.R. 200 Appendix XII. Their responses are not displayed in SAM. They are sent to FAPIIS.gov for display as applicable. Maintaining an active registration in SAM demonstrates the registrant responded to the proceedings questions.

Exclusion Summary

Active Exclusions Records?

No

SAM Search Authorization

I authorize my entity's non-sensitive information to be displayed in SAM public search results:

Yes

Entity Types

Business Types

Entity Structure Entity Type Organization Factors

U.S. Government Entity US Local Government (blank)

Profit Structure

(blank)

Socio-Economic Types

Check the registrant's Reps & Certs, if present, under FAR 52.212-3 or FAR 52.219-1 to determine if the entity is an SBA-certified HUBZone small business concern. Additional small business information may be found in the SBA's Dynamic Small Business Search if the entity completed the SBA supplemental pages during registration.

Government Types

U.S. Local Government

Municipality

City

Financial Information	
Accepts Credit Card Payments No	Debt Subject To Offset No
EFT Indicator 0000	CAGE Code 5EQJ3

Points of Contact

Electronic Business

MARCIA BROOKS, CITY CLERK/TREASURER

110 West Clark Street
Oxford, Georgia 30054
United States

BILL ANDREW, CITY MANAGER 110 West Clark Street
Oxford. Georgia 30054

Oxford, Georgia 3005
United States

Government Business

% 110 West Clark Street MARCIA BROOKS, CITY CLERK/TREASURER Oxford, Georgia 30054

United States

BILL ANDREW, CITY MANAGER 110 West Clark Street

Oxford, Georgia 30054 United States

Past Performance

MARCIA BROOKS, CITY CLERK/TREASURER Oxfo

110 West Clark Street Oxford, Georgia 30054

United States

BILL ANDREW, CITY MANAGER 110 West Clark Street

Oxford, Georgia 30054

United States

Service Classifications

NAICS Codes

Primary NAICS Codes NAICS Title

Disaster Response

This entity does not appear in the disaster response registry.

Milestone Project Kickoff Meeting	Dell'acceptate	Danna sikilika	5				Year	2023								Yea	r 2024									Year	2025				-				Year	2026		
Milestone	Deliverables	Responsibility	Funding Source	1	2 3	4 5	6	7 8	3 9	10	11 :	12 1	2	3	4 5	6	7	8	9 10	11	12	1	2 3	3 4	5	6	7	8	9 :	10 11	12	1	2	3 4	5	6	7	8 9 10
Project Kickoff Meeting	NA	A & E Consultant and City	City of Oxfod																																			
Concept Deisgn	Concept Drawings, Preliminary Opinion of Probable Cost	A & E Consultant and City	City of Oxfod																																			
City Engagement Process	Boards for Presentation of Concept Design,	A & E Consultant, City Representatives,	Charle Or fall																																			
Design Development	Comment Cards, Community Meeting	Community A & E Consultant and City	City of Oxfod City of Oxfod							\vdash		_	+			+	+		_	+-	+	-	_	+	+	+	\vdash	-		_	+ -		-	-	-			+++
Design Development	Design Development Progress Sets	A & E CONSUITANT AND CITY	City of Oxfou	\vdash	_									\vdash	_	+	+	-	_	+	+	-	_	+	+	+		_	-	-			-					-+-+
Construction Documents	Progress Sets - 40%, 60%, 95%, 100% to City	A & E Consultant and City	City of Oxfod																																			
Permitting	Land Disturbance Permit, Evnrionmental Assessment	A & E Consultant and City	City of Oxfod																																			
Bidding and Award	Bid Assistance	A & E Consultant and City	City of Oxfod																																			
Establish ESPC Measures	Construction	A & E Consultant, City, and Contrctor	INO Grant																																			
Clearing and Grubbing	Construction	A & E Consultant, City, and Contrctor	INO Grant																																			
Grading	Construction	A & E Consultant, City, and Contrctor	INO Grant																																			
Multi-Use Trail Construction	Construction	A & E Consultant, City, and Contrctor	INO Grant																																			
Maintenance & Warranty Period	Replace and Repair	A & E Consultant, City, and Contrctor	INO Grant																																			

November 16, 2022

Bill Andrew City Manager City of Oxford Oxford, GA 30054

Dear Mr. Andrew:

I am writing in strong support of the efforts by the City of Oxford to secure an Improving Neighborhood Outcomes in Disproportionally Impacted Communities grant. Have the funds provided by this grant would make it possible for the city to better serve underprivileged populations of Oxford.

The advantages of the grant would allow for greater access to walking paths, parks, recreational facilities, and access to local, sustainably produced healthy food for families. The advantages of access to such resources are well documented and has been an essential part of the literature in the field of public health. Oxford has a population that is in the aggregate less financially affluent than the population of the surrounding Newton County. Greater access to parks, recreational facilities, and health supporting food will make a material difference in the quality, and to some extent, the quantity of life of Oxford residents. The relevant scholarship reliably demonstrates the benefits to both physical and mental health of these types of resources.

For the reasons discussed above, I wholeheartedly endorse Oxford's application for an Improving Neighborhood Outcomes in Disproportionally Impacted Communities grant.

With every best wish,

Michael McQuaide 1026 Emory Street Oxford, GA 30054 From: <u>James Windham</u>

Sent: Monday, November 14, 2022 3:44 PM

To: <u>David Eady</u>
Cc: <u>Bill Andrew</u>

Subject: Councilman Windham Ltr

Mayor David S. Eady Oxford City Hall 110 W. Clark Street Oxford, GA 30054

Mayor Eady;

We support the city of Oxford's grant application for Soule Street. We believe the proposed sidewalk/trail on Soule will provide safer access to the current trail and the planned trail not only by the general public but also by an under served section of our community. It will also provide safe access by the public school on Soule which should promote educational use of both the trail and the restored wetland on the east side of the city.

Good connection of trail systems will increase the use of the trails for recreational use and general destination walking and biking as the connectivity to other trails in the county and the region are planned and completed.

Good trails and sidewalks create a stronger sense of community as users see and interact with fellow users.

Best Regards

Jim and Penny Windham

Mayor David S. Eady Oxford City Hall 110 W. Clark Street Oxford, GA 30054

Dear Mayor Eady,

As chair of Oxford's Sustainability Committee, I am writing to express our enthusiastic support for the City of Oxford's application for an Improving Neighborhood Outcomes in Disproportionately Impacted Communities Program grant to build a 10-foot multi-use trail on Soule Street.

The goal of Oxford's Sustainability Committee is "to help the City of Oxford in becoming a sustainable community that provides for its present environmental, social, and economic needs in an equitable and fair fashion without compromising the ability of future generations to meet their own needs". The building of this trail aligns with all aspects of the committee's mission.

This new trail will significantly improve connectivity within the city and better allow all city residents to connect with existing nearby trail systems. Providing our residents with improved access to greenspaces and recreational facilities is vital to maintaining a healthy, happy, and sustainable community. Additionally, building this section of trail fits in well with the city's overall streets and trails plan, particularly with the developed of the Oxford Greenway along Dried Indian Creek.

Sincerely,

Melissa Hage

Maino Hyp

Chair of the Oxford's Sustainability Committee



Office of the Dean

Kenneth Carter
Interim Dean
Charles Howard Candler Professor of Psychology

November 15, 2022

Mayor David S. Eady Oxford City Hall 110 W. Clark Street Oxford, GA 30054

Dear Mayor Eady,

On behalf of Oxford College of Emory University, I am writing to express our support for the City of Oxford's application for an Improving Neighborhood Outcomes in Disproportionately Impacted Communities Program grant to build a 10-foot multi-use trail on Soule Street, providing connectivity from Hull Street to Dried Indian Creek.

We appreciate the city's commitment to preserve our local natural resources and to provide our community with opportunities to engage in safe, outdoor recreation activities. A safe and vibrant trail network has the potential to be a highly beneficial natural resource for the students, faculty, and staff of the college to include academic initiatives and recreational opportunities, and this project will be a key segment in eventually providing connectivity to the city's existing trail system.

We are pleased to express our support for this project.

Sincerely,

Kenneth Carter Interim Dean

Oxford College of Emory University



CITY OF OXFORD POLICE DEPARTMENT



Mark A. Anglin Chief of Police

November 16, 2022

Mayor David S. Eady Oxford City Hall 110 W. Clark Street Oxford, GA 30054

The park at Asbury has become quite popular with the residents of Oxford and Newton County. It is a major attraction for those who like a clean, safe environment to play, celebrate birthdays and other occasions. Once people visit the park, they see the city and the beauty which then leads to increased foot traffic. We have become a destination for walkers, runners, and cyclists to enjoy our mostly flat streets and trails.

With the increased pedestrian traffic from the community and surrounding area I have observed some congestion with the vehicle traffic. After hearing of the proposed grant for a multi-use trail on W. Soule Street, I believe it will only enhance the community, make it safer for pedestrians to enjoy the beauty of Oxford, and add value to the community overall. Enhancing the current trail with connecting points will afford a safer place for those who enjoy our community. I completely support the multi-use trail project.

Sincerely, Mark S. Infloo



November 16, 2022

Mayor David S. Eady Oxford City Hall 110 West Clark Street Oxford Georgia 30054

Dear Mayor Eady:

Please accept this letter as a wholehearted endorsement of the City of Oxford's application for a Governor's Office of Planning and Budget Improving Neighborhood Outcomes in Disproportionally Impacted Communities grant.

Newton Trails, Inc., is a non-governmental, not-for-profit organization. For nearly 30 years, it has worked throughout Newton County to advance its mission "to promote, develop, and sustain a connected system of greenway trails which support vibrant, healthy, and prosperous communities and the conservation of natural habitats, plants, and wildlife."

The City of Oxford's efforts to develop a connected trail system for bicycle and pedestrian traffic, recreation, exercise, and natural resource conservation aligns with all aspects of Newton Trails' mission.

Oxford's proposed project, i.e., building a multi-use path along the entire length of Soule Road, is a crucial element of the trail system the city is building. It will be Oxford's first east-west, cross-town trail. It will connect the City's two north-south trails thus providing safe, alternative transportation and recreation trails throughout the city. It will be paved, making it accessible to all, including people with mobility issues. It aligns with Newton County's recently approved Trails Masterplan and will become part of the County's expanding and interconnected system of multi-use trails.

Sincerely,

Duane Merlin Ford

Quare Melin Ford

Chair for Newton Trails, Inc., Board of Directors

PO Box 2010, Covington GA 30015

Soule Street in Oxford, Georgia

1.











































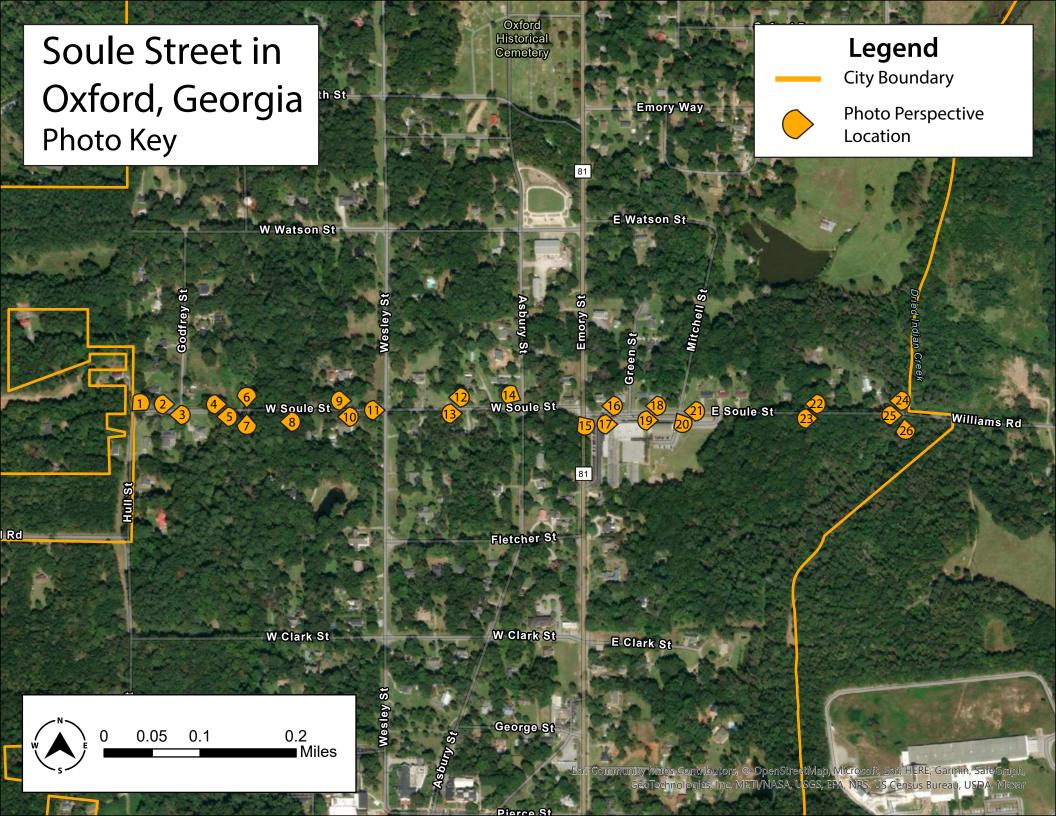


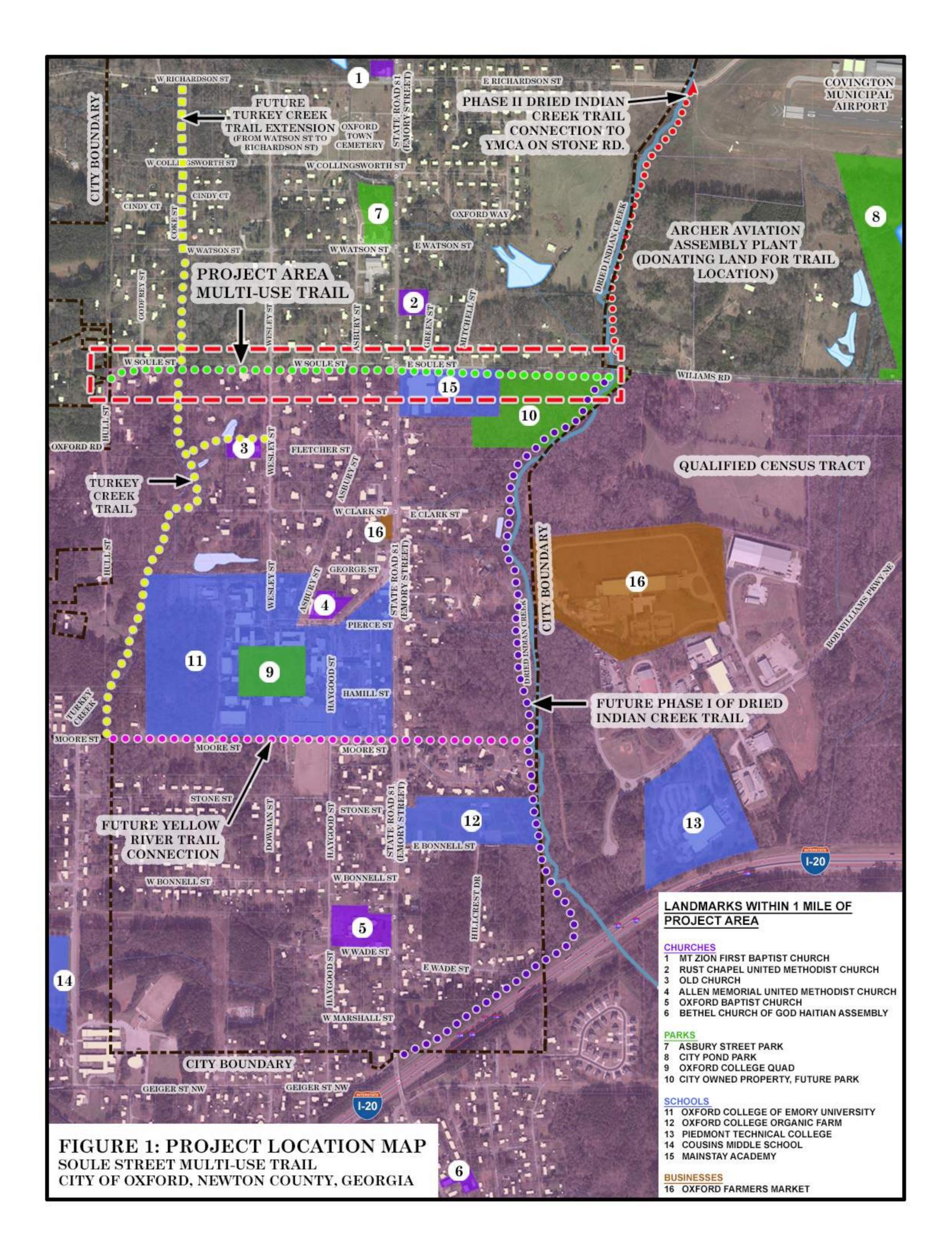














Atkins North America, Inc. 1600 RiverEdge Parkway, NW, Suite 700 Atlanta, Georgia 30328 Telephone: +1.770.933.0280

www. atkins global. com/nor that merica

CONCEPTUAL COST ESTIMATE
SOULE STREET MULTI-USE TRAIL (FROM HULL STREET TO DRY INDIAN CREEK - 10' WIDE CONCRETE TRAIL)

CITY OF OXFORD, GEORGIA, NEWTON COUNTY
Prepared by: Atkins North America, Inc., John Boudreau, RLA
Date 3-9-23

CPANT /	CONSTRUCTION ITEMS

GRANT APPLICATION CONSTRUCTION ITEMS							
Item Number	Item Description	Unit	Quantity	Unit Price	Cost		
CLEARING &	GRADING						
210-0100	COMPLETE PROJECT)	LS	1	\$300,000.00	\$300,000.00		
				Subtotal:	\$300,000.00		
DEMOLITION							
201-1500	CLEARING AND GRUBBING (TREE & STUMP REMOVAL AND UNDERGROWTH VEGETATION)	LS	1	\$75,000.00	\$75,000.00		
UNDEF	REMOVE CULVERT, INCLUDES PIPE, CONCRETE, HEADWALLS, ASPHALT ROAD BASE	EA	1	\$50,000.00	\$50,000.00		
UNDEF	CONCRETE REMOVAL (DRIVEWAYS)	SY	375	\$35.00	\$13,125.00		
UNDEF	CONCRETE REMOVAL (SIDEWALKS)	SY	75	\$25.00	\$1,875.00		
UNDEF	ASPHALT PAVEMENT REMOVAL (DRIVEWAYS)	SY	150	\$20.00	\$3,000.00		
UNDEF	GRAVEL REMOVAL (DRIVEWAYS) ASPHALT PAVEMENT AND BASE REMOVAL	SY	225	\$15.00	\$3,375.00		
UNDEF	DECORATIVE PAVER REMOVAL (DRIVEWAY)	SY SF	500	\$30.00	\$15,000.00		
UNDEF	REMOVE GUARDRAIL	LF	200 65	\$15.00 \$10.00	\$3,000.00 \$650.00		
UNDEF	REMOVE PAVEMENT MARKINGS	SY	1000	\$5.00	\$5,000.00		
ONDE		31	1000	Subtotal:	\$170,025.00		
EROSION COL	I NTROL ITEMS			oubtotui.	\$170,023.00		
163-0232	TEMPORARY GRASSING	AC	5.00	\$800.00	\$4,000.00		
163-0240	MULCH	TN	10	\$130.00	\$1,300.00		
163-0300	CONSTRUCTION EXIT	EA	1	\$1,712.00	\$1,712.00		
163-0550	CONSTRUCT AND REMOVE INLET SEDIMENT TRAP	EA	4	\$500.00	\$2,000.00		
165-0010	MAINTENANCE OF TEMPORARY SILT FENCE, TP A (NON SENSITIVE)	LF	2250	\$1.21	\$2,722.50		
165-0030	MAINTENANCE OF TEMPORARY SILT FENCE, TP C (DOUBLE ROW, SENSITIVE)	LF	2250	\$1.21	\$2,722.50		
165-0101	MAINTENANCE OF CONSTRUCTION EXIT	EA	1	\$710.00	\$710.00		
165-0105	MAINTENANCE OF INLET SEDIMENT TRAP	EA	4	\$90.00	\$360.00		
167-1000	WATER QUALITY MONITORING AND SAMPLING	EA	4	\$500.00	\$2,000.00		
167-1500	WATER QUALITY INSPECTIONS	MO	10	\$1,350.00	\$13,500.00		
171-0010	TEMPORARY SILT FENCE, TYPE A (NON SENSITIVE)	LF	4500	\$2.53	\$11,385.00		
171-0030	TEMPORARY SILT FENCE, TYPE C (DOUBLE ROW, SENSITIVE)	LF	4500	\$3.82	\$17,190.00		
643-8200	BARRIER FENCE (ORANGE) 4 FT. (TREE PROTECTION)	LF	4500	\$2.00	\$9,000.00		
716-2000	EROSION CONTROL MATS, SLOPES	SY	1000	\$1.04	\$1,040.00		
UNDEF	CONCRETE WASHOUT	EA	1	\$2,000.00	\$2,000.00		
ACCRECATE	CONCRETE, AND ASPHALT ITEMS			Subtotal:	\$71,642.00		
310-5040	GR AGGR BASE CRS, 4 INCH, INCL MATL	SY	5000	\$20.00	\$100,000.00		
310-5040	GR AGGR BASE CRS, 4 INCH, INCL MATL (GRAVEL DRIVEWAYS)	SY	225	\$25.00	\$5,625.00		
010 00 10	RECYC ASPH CONC 9.5 MM SUPERPAVE, TYPE II, GP 2 ONLY, INCL BITUM MATL & H LIME	0.	220	Ψ20.00	ψ0,020.00		
402-3103	(DRIVEWAYS)	TN	20	\$110.00	\$2,200.00		
441-0106	CONC SIDEWALK, 6 INCH (INCLUDES PAVER BASE AND ADA RAMPS AND DETECTABLE WARNING STRIP)	SY	4900	\$55.00	\$269,500.00		
441-0106	DRIVEWAY CONCRETE, 6 IN TK	SY	375	\$70.00	\$269,500.00		
441-6012	CONC CURB & GUTTER, 6 IN X 24 IN, TP 2	LF	750	\$25.00	\$18,750.00		
444-1000	SAWED JOINTS IN EXISTING PAVEMENTS - PCC	LF	250	\$5.70	\$1,425.00		
111 1000			200	Subtotal:	\$423,750.00		
RETAINING W	ALL ITEMS				¥ 120,1 00100		
500-3120	GDOT 9031L CONCRETE GRAVITY WALL - TYP. SECTION 'A'	CY	100	1000	\$100,000.00		
500-3120	GDOT STD 4949D, TYPE P1 & P2 - CLASS 'A' CONCRETE	CY	260	1200	\$312,000.00		
UNDEF	WALL CAP	LF	800	50	\$40,000.00		
500-3120	RAILING - 42" HT.	LF	800	125	\$100,000.00		
				Subtotal:	\$552,000.00		
STORM DRAIN							
603-2024	STN PLACED RIVER ROCK, TP 1, 24 IN	SY	1000	\$75.00	\$75,000.00		
UNDEF	STORM PIPE - 48 INCH (AT TURKEY CREEK)	LF	50	\$130.00	\$6,500.00		
UNDEF	CONCRETE HEADWALL	EA	2	\$10,000.00	\$20,000.00		
550-1180	STORM DRAIN PIPE, 18 INCH	LF	750	\$45.00	\$33,750.00		
668-1100	CATCH BASIN	EA	4	\$4,000.00	\$16,000.00		
SIGNING AND	MARKING ITEMS			Subtotal:	\$151,250.00		
653-1704	MARKING ITEMS THERMOPLASTIC SOLID TRAF STRIPE, 24 INCH, WHITE (STOP BAR)	LF	126	\$7.00	\$882.00		
653-1704	THERMOPLASTIC SOLID TRAF STRIPE, 24 INCH, WHITE (STOP BAR) THERMOPLASTIC SOLID TRAF STRIPE, 8 INCH, WHITE (CROSSWALKS)	LF	600	\$2.50	\$1,500.00		
653-1604	THERMOPLASTIC SOLID TRAF STRIPE, 8 INCH, WHITE (CROSSWALKS) THERMOPLASTIC PVMT MARKING, HANDICAP SYMBOL (AT SCHOOL)	EA	3	\$400.00	\$1,500.00		
UNDEF	HANDICAP SIGNAGE (INCLUDES DECORATIVE POLE) (AT SCHOOL)	EA	3	\$1,200.00	\$3,600.00		
UNDEF	SOLID WHITE, 4 INCH (PARKING STALLS) (AT SCHOOL)	LF	300	\$1.00	\$300.00		
UNDEF	RESET TRAFFIC SIGN	EA	19	\$500.00	\$9,500.00		
UNDEF	TRAIL SIGNAGE	EA	10	\$1,000.00	\$10,000.00		
		T		Subtotal:	\$26,982.00		
L	ı	1			,		

Item Number	Item Description	Unit	Quantity	Unit Price	Cost
LANDSCAPE I	TEMS				
TREES					
UNDEF	SHADE TREE - 10'-12' HT.		60	\$1,200.00	\$72,000.00
UNDEF	MID-STORY TO UNDERSTORY TREE - 8'-10' HT.		30	\$800.00	\$24,000.00
SHRUBS					
UNDEF	LARGE SHRUBS - 3 GAL. (4'-6' HT.)		250	\$75.00	\$18,750.00
UNDEF	SMALL SHRUBS - 3 GAL. (3'-4' HT.)	EA	150	\$50.00	\$7,500.00
PERENNIALS	AND GROUNDCOVERS				
UNDEF	PERENNIALS & GROUNDCOVERS - 1 GAL.	EA	1000	\$20.00	\$20,000.00
STREAM RES	TORATION PLANTINGS				
UNDEF	PERENNIALS, BRUSH BUNDLES & LIVE STACKS	LS	1	\$25,000.00	\$25,000.00
BULK AND OT	HER MATERIALS				
UNDEF	RIPARIAN SEED MIX	AC	1.00	\$2,500.00	\$2,500.00
700-9300	SEED - BERMUDA (TIFTUF)	SY	3	\$2,500.00	\$7,500.00
700-9300	SOD - BERMUDA (TIFTUF)	SY	3000	\$7.58	\$22,740.00
702-9025	LANDSCAPE MULCH - PINE STRAW MULCH - 4" THICK LAYER	SY	4762	\$4.00	\$19,048.00
708-1000	PLANT TOPSOIL	CY	500	\$50.00	\$25,000.00
700-7000	AGRICULTURAL LIME	TN	20	\$77.24	\$1,544.80
700-8000	FERTILIZER MIXED GRADE	TN	8	\$735.58	\$5,884.64
700-8100	FERTILIZER NITROGEN CONTENT	LB	1000	\$2.38	\$2,380.00
				Subtotal:	\$253,847.44
SITE FURNISH	IINGS				
754-5000	BENCH, 8 FT	EA	12	\$2,000.00	\$24,000.00
UNDEF	RELOCATE WASTE RECEPTACLE UNIT	EA	5	\$300.00	\$1,500.00
UNDEF	BIKE RACK	EA	4	\$1,500.00	\$6,000.00
UNDEF	TRAIL BOLLARD	EA	19	\$1,000.00	\$19,000.00
				Subtotal:	\$50,500.00
	Su	btotal Cons	truction Cost fo	r Grant Application Items On	y \$1,999,996.44
CITY OF C	XFORD CONTRIBUTION TOWARDS COMPLETING MULTI-USE TR	AIL PRO	JECT		
150-1000	TRAFFIC CONTROL	LS	1	\$50,000.00	\$50,000.00
151-1000	MOBILIZATION	LS	1	\$50,000.00	\$50,000.00
101 1000	THOSE CONTRACTOR			Subtotal:	\$100,000.00
MISCELLANE	I DIIS ITEMS			- Gubtotui.	ψ100,000.00
UNDEF	CONSTRUCTION MATERIAL TESTING	LS	1	\$20,000.00	\$20,000.00
UNDEF	GEOTECHNICAL REPORT WALL FOUNDATION INVESTIGATION (WFI)	LS	1	\$15,000.00	\$15,000.00
999-0000	MISCELLANEOUS CONSTRUCTION CONTINGENCY (AS DIRECTED BY ENGINEER)	ALLOW	· ·	\$100,000.00	\$100,000.00
000 0000	INTEGER INCOME CONTINUE TO THE BIRLOTED BY ENGINEERLY	7122011		Subtotal:	\$135,000.00
LITILITY RELO	CATION, RESET AND ADJUST ITEMS			- Gubtotui.	ψ100,000.00
UNDEF	RELOCATE PED. SIGNAL PUSH BUTTON POLE	EA	2	\$5,000.00	\$10,000.00
UNDEF	RESET EX. DRIVEWAY PAVERS TO FINISH GRADE	SF	500	\$20.00	\$10,000.00
UNDEF	RESET WOOD FENCE	LF	30	\$10.00	\$300.00
UNDEF	RELOCATE UTILITY POLE	EST.	11	\$10.00	\$110,000.00
UNDEF	RESET UTILITY POLE GUY WIRES	EST.	3	\$10,000.00	\$7,500.00
UNDEF	REMOVE UTILITY POLES	EST.	3	\$2,500.00	\$7,500.00
UNDER	REMOVE OTILITY FOLES	E31.	3	\$2,500.00	\$145,300.00
OTHER BRO !!	 ECT RELATED COST			Sublotal.	φ140,300.00
UNDEF	OVERALL PROJECT CONSTRUCTION COST CONTINGENCY	EST.	1	\$476.240.60	\$476.240.60
			1	\$476,249.69	\$476,249.69
UNDEF	RIGHT OF WAY/ EASEMENTS	EST.	1	\$50,000.00	\$50,000.00
UNDEF	SURVEY, ENGINEERING AND DESIGN COST 12% OF OVERALL CONSTRUCTION COST	EST.	1	\$342,899.78	\$342,899.78
UNDEF	PERMITTING CONSTRUCTION ADMINISTRATION	EST.	1	\$15,000.00	\$15,000.00
UNDEF	CONSTRUCTION ADMINISTRATION	EST.	1	\$50,000.00	\$50,000.00
				Subtotal:	\$934,149.47

Subtotal Cost Estimate Contribution by the City of Oxford \$1,314,449.47

TOTAL OVERALL PROJECT COST ESTIMATE \$3,314,445.91

COST ESTIMATE IS BASED ON CONCEPTUAL TRAIL ALIGNMENT, GDOT MEANS PRICING SUMMARY REPORT, AND ATKINS NORTH AMERICA, INC. RECENTLY BID AND COMPLETED TRAIL PROJECT EXPERIENCE THROUGHOUT METRO ATLANTA AREA.

From: <u>dseady@gmail.com</u>

Sent: Wednesday, May 31, 2023 12:46 PM

To: George Holt; Mike Ready; Laura McCanless; Erik Oliver; Jeff Wearing;

James Windham

Cc: 'george'; Erik B. Oliver; David Eady; Bill Andrew; Marcia Brooks; Mark

Anglin; Jody Reid

Subject: FW: Funding Request: Archway Partnership Opportunity for Newton

County

Attachments: NCT Archway Funding Proposal- City of Oxford.pdf

NCT Funding History-Proposed Funding 053023.pdf

McDuffie County 2022 In Review.pdf
NCT Accomplishments 2013-2015.docx
NCT HISTORY SUMMARY 5 23 22.pdf

Good afternoon, everyone. I mentioned previously that Newton County Tomorrow (NCT), of which Oxford is a founding member and for which I serve as vice-chair, has been invited by the University of Georgia to become an Archway Community supported by the <u>Archway Partnership Program</u> starting July 2023. This would mean there would be a full-time professional, employed by UGA, who would work out of The Center in Covington and help facilitate initiatives/projects and leverage resources from UGA (and beyond).

In order to capitalize on this opportunity, each NCT contributing entity—county, cities, school system, Newton County water and sewer authority, Chamber of Commerce, etc.—is being asked to increase their funding support to cover an annual cost of \$70,000 that is then doubled by UGA with a \$140,000 match in resources and support.

Oxford's annual contribution to NCT is currently \$3,600; this would increase our annual contribution to \$6,776 (an additional \$3,176/year). We should see far beyond this cost in returned value from being an Archway Community, based on testimonials from City of Thomson and McDuffie County officials we met with earlier this month and many others who have participated in this program. It is an annual commitment that can continue until we all are ready to exit the program. This program cost is incorporated into the operating budget for FY24.

More details are in Debbie Harper's email below. We will discuss further at the council meeting.

All the best, David

David Stone Eady
Mayor, City of Oxford
dseady@oxfordgeorgia.org
(678) 570-9030

From: Debbie Harper <dharper@newtonchamber.com>

Sent: Tuesday, May 30, 2023 9:24 PM

To: David Eady <dseady@oxfordgeorgia.org>

Subject: Funding Request: Archway Partnership Opportunity for Newton County

Mayor Eady-

Our community, through the work of Newton County Tomorrow has the opportunity to become an Archway Community. Archway Communities are supported by the University of Georgia's Archway Partnership.

- This link will give you details about the Archway Partnership and the work they do throughout the state: https://www.archwaypartnership.uga.edu/about/
- Archway
 History/Testimonial: https://www.archwaypartnership.uga.edu/about/archway-history/

What does this mean for us?

As an Archway community, we would have a full time Archway professional working in our community. They would be housed at The Center and work at the direction of Newton County Tomorrow and its stakeholders.

The Investment?

The cost to be an Archway Community is \$70,000/year. The University of Georgia doubles that investment with \$140,000 of resources and projects that are directed back to our community.

Funding Request:

Attached is a draft of what the additional investment from the City of Oxford along with the other funding partners would be to support the Archway program. There is also a comparison of Newton County Tomorrow funding partners in FY 2013 to the proposed funding for FY24. You will see it is now spread across our communities and community partners, so everyone has some skin in the game so to speak.

Earlier this month Newton County Tomorrow took a learning trip to a current Archway community, McDuffie County to visit with their Archway steering committee and see the work being done. The collaboration and community

involvement was most impressive. Attached is the McDuffie County Archway Partnership 2022 In Review.

Don't hesitate to reach out with any questions you may have.

Thank you for your support of our community! Debbie

Here to Help~

Debbie D. Harper President / IOM

2101 Clark Street Covington, GA 30014

Visit: Newton Chamber



Work: <u>770.786.7510 ext. 3000</u>

Mobile: <u>770.314.4182</u>

Email: dharper@newtonchamber.com

Like us on Facebook

Our Mission: The Newton Chamber of Commerce will a **CATALYST** for business growth, an **ADVOCATE** for businesses among our community partners, and a **CHAMPION** for better quality of life.



PERSONAL (06,788) 1338-8 (13,1991) 447.6 (16,788) MOIDER VENUELS 488,860 (13,1991) 457.6 (17,1	RESSESSMENT OF EXISTING REAL PROP REASESSMENT OF EXISTING REAL PROP REASESSMENT OF EXISTING REAL PROP REASESSMENT OF EXISTING REAL PROP REAL 36,576,342 6,634,785 70,707 11,1393 11,1393 10,139	ITY: NEV	VTON	TAXING JURISDICTION:		OXFORD
RESCRIPTION 2022 DIGEST REASSESSMENT OF EXISTING REAL PROP RESCRIPTION REAL 36,576,342 6354,785 REASSESSMENT OF TO TAXABLE DIGEST 70 TAXABLE DIGEST 70 TAXABLE DIGEST 113,330 43,042 43,042 113,330 447,6 113,330 447,6 113,330 447,6 113,330 447,6 113,330 447,6 113,330 447,6 113,330 447,6 113,330 447,6 113,330 447,6 113,330 447,6 113,330 447,6 113,330 447,6 113,330 447,6 113,330 447,6 113,330 447,6 113,330 447,6 113,330 447,6 447,6 113,330 113,30 113,300 113	REASSESSMENT OF EXISTING RELAPION TO THER CHANGES 2023 DIGEST TO TAXABLE DIGEST TO T					
PESCHIPTION REAL 9.6,776,242 9.6,766,243 1.0,2772 MORIS HOMES 1.0,0 1.1,9390 1	BEATING REAP PROP TO TAXABLE DIGIST 2023 DIGIST 1, 2023 DIGIST 202	ENTER VA	LUES AND MILLAGE RATE			BOXES BELOW
PRESONAL MORE HOMES ASSAGO MORE HOMES ASSAGOO MORE HOMES AS	PERSONAL 104,774 MORIS HOMES 48,960 MORIS HOMES M	DESCRIPTION	2022 DIGEST			2023 DIGEST
MODIE HOMES TIMERS 100% 0 TIMERS 100% 0 TIMERS 100% 0 TIMERS 100% 10 TRANSPORT CQUIP 169.200 169.200 169.200 179.200 189.286 189.286 189.285 189.285 189.285 189.285 189.285 189.285 189.285 189.285 189.285 189.285 189.285 189.285 189.285 189.285 189.285 189.285 189.285 189.285 189.286 3.565.77 3.7405,786 6.354,785 189.286 3.565.77 3.7405,785 189.286 3.565.77 3.7405,785 189.286 3.565.77 3.7405,785 189.286 3.7405,785 189.286 3.7405,785 189.286 3.7405,785 189.286 3.7405,785 189.286 3.7405,785 189.286 3.7405,785	MORIE HOME MORIE	REAL	36,576,342	6,354,785	73,079	43,004,2
MOBILE HOMES MOSC MEAVY DUTY EQUIP 189,200 189,200 189,300 180,300 1	MORE HOMES INDRES-100N INDRES	PERSONAL	204,774		(66,288)	138,4
THARF JODY SQUIP 165200 16530000 16530000 16530000 165300000 1653000000 16530000000 1653000000000000000000000000000000000000	INDIGEN LOOK 0 0	MOTOR VEHICLES	458,960		(11,930)	447,0
18,196 15,10 15,	18,186 15,10 15,00 15,					4
GROSS DIGEST 37,409,756 6,354,785 (213.325) 43,741,2 EXEMPTIONS 3,356,509 9,98,186 3,557,7 NIT DIGEST 33,851,447 6,354,785 (122.511) (40,085,4 (PYD) (RVA) (NAG) (CVD) 2022 MILLAGE RATE: 5,444 2023 MILLAGE RATE: 5,4 CALCULATION OF ROLLBACK RATE DESCRIPTION ABSERVATION AMOUNT FORMULA 2022 NET Digest PryD 333,851,147 T value Added Reassessment of Existing Real Property RVA 6,354,785 Other Net Changes to Taxable Digest PryD 333,851,147 T value Added Reassessment of Existing Real Property RVA 6,354,785 Other Net Changes to Taxable Digest CVD 80,083,421 (PYD-REVA-NAG) 2023 Net Digest CVD 80,083,421 (PYD-REVA-NAG) Millage Equivalent of Reassessed Value Added ME 0,863 (RVA/CYD) PrVM Millage Equivalent of Reassessed Value Added ME 0,863 (RVA/CYD) PrVM Rollback Millage Rate for 2023 RR - ROLLBACK RATE 4,581 PYM - ME CALCULATION OF PECENTAGE INCREASE IN PROPERTY TAXES the 2023 Proposed Millage Rate for this Taxing Jurisdiction exceeds Rollback Millage Rate 2023 Millage Rate 9 CALCULATION OF PECENTAGE INCREASE IN PROPERTY TAXES I hereby certify that the amount indicated above is an accurate accounting of the total net assessed value added by the reassessment of existing real property for the tax year for which this rollback millage rate is being computed. Chairman, Board of Tax Assessors Oate Tax Collector or Tax Commissioner Date Thereby certify that the values shown above are an accurate representation of the digest values and exemption amounts for the applicable tax years. CHECK THE APPROPRIATE PARAGRAPH BELOW THAT APPLES TO THIS TAXING JURISDICTION If the final millage rate set by the authority of the taxing jurisdiction for tax year 2023 and 48-3-32.1 as evidenced by the attached copies of the published The year history and current digest" advertisement and the "Notice of innert to increase Taxes" showing the times and places when and where the required public hearings were held, and a copy of the press release provided to the local media. The final millage rate set by the authority of the taxin	GROSS DIGST TATAPTIONS S 3.558.09 S 93.86 S 3.558.09 S 93.86 S 3.558.09 RVA) RVA) RVA) RVAD CALCULATION OF ROLLBACK RATE CALCULATION OF ROLLBACK RATE DESCRIPTION ABBREVANTON AMOUNT FORMULA 2022 MILLAGE RATE: S.444 CALCULATION OF ROLLBACK RATE DESCRIPTION ABBREVANTON AMOUNT FORMULA 2022 MILLAGE RATE: PVD 33.851,147 CVALCULATION OF ROLLBACK RATE PVD 40.083.421 (PVD+RVA+NAG) CVD 40.083.421 (PVD+RVA+NAG) RR-ROLLBACK RATE ALGE PVM Millage Entre for 2023 RR - ROLLBACK RATE ALGE ROLLBACK RATE ALGE ALGE ROLLBACK RATE ALGE ROLLBACK		-			
EXEMPTIONS 3.38,609 93,186 3.657, NET DIGEST 33,851,147 6.354,785 (1322.511) 40,083,4 (PYD) (RVA) (NAG) (CYD) 2022 MILLAGE RATE: 5.464 2023 MILLAGE RATE: 5.464 (CYD) 2023 MILLAGE RATE: 5.464 2023 MILLAGE RATE: 5.464 (CYD) 2024 MILLAGE RATE: 5.464 2023 MILLAGE RATE: 5.464 (CYD) 2022 MILLAGE RATE: 5.464 2023 MILLAGE RATE: 5.464 (CYD) 2022 MILLAGE RATE: 7.464 (CYD) 2023 MILLAGE RATE: 7.464 (CYD) 2024 MILLAGE RATE: 7.464 (CYD) 2024 MILLAGE RATE: 7.464 (CYD) 2025 MILLAGE RATE: 7.464 (CYD) 2026 MILLAGE RATE: 7.464 (CYD) 2026 MILLAGE RATE: 7.464 (CYD) 2027 MILLAGE RATE: 7.464 (CYD) 2028 MILLA	Part					· · · · · · · · · · · · · · · · · · ·
NET DIGEST 33,851,147 6,354,785 (122,511) 40,083.4	NET DIGEST 33.851,147 (6.354,785 (122,511) 40,083.4 (PYD) (RVA) (NAG) (CVD) 2022 MILLAGE RATE: 5.444 2023 MILLAGE RATE: 5.44 CALCULATION OF ROLLBACK RATE DESCRIPTION ABBREVIATION AMOUNT FORMULA 2022 HOLLBACK RATE DESCRIPTION ABBREVIATION AMOUNT FORMULA 2022 HOLLBACK RATE PD 33.851,147 (*Value Added Reassessment of Existing Real Property RVA 6,354,785 Other Net Changes to Taxable Digest NAG (122,511) 2023 NET Digest Property RVA 6,354,785 Other Net Changes to Taxable Digest NAG (122,511) 2022 Millage Rate PVM 5,444 PPM Millage Entire Internate of Reassessed Value Added ME 0,863 (RVA/CVD) PPM. Millage Entire Internate Internate Internate Internate Internate Internate Internate International Int			6,354,785		
CALCULATION OF ROLLBACK RATE DESCRIPTION ABBREVATION ABOUTH ABBREVATION ABBREVATION ABBREVATION ABBREVATION ABBREVATION ABBREVATION ABBREVATION ABBREVATION ABBREVATION ABBREV	CALCULATION OF ROLLBACK RATE S.44 2023 MILLAGE RATE: S.4		· · · ·			
CALCULATION OF ROLLBACK RATE DESCRIPTION ABBREVIATION AB	CALCULATION OF ROLLBACK RATE DESCRIPTION ABBREVIATION AB	NET DIGEST		, ,		
CALCULATION OF ROLLBACK RATE DESCRIPTION ABBREVIATION ABCRETION ABBREVIATION ABOR ABBREVIATION	CALCULATION OF ROLLBACK RATE DESCRIPTION ABBREVIATION ABOULAND ABBREVIATION ABOULAND ABBREVIATION ABOULAND ABBREVIATION ABOULAND ABBREVIATION ABB		(PYD)	(RVA)	(NAG)	(CYD)
CALCULATION OF ROLLBACK RATE DESCRIPTION ABBREVIATION ABABREVIATION ABABREVIATION ABABREVIATION ABABREVIATIO	CALCULATION OF ROLLBACK RATE DESCRIPTION ABBREVIATION BAS (122,511) COTHEN NET Changes to Taxabel Digest CYD A0,083,421 (PYD-RVA-NAG) COTHEN NET Changes to Taxabel Digest CYD A0,083,421 (PYD-RVA-NAG) COTHEN NET Changes to Taxabel Digest CYD A0,083,421 (PYD-RVA-NAG) COTHEN NET Changes to Taxabel Digest COTHEN NET CHANGES TO TAXABEL ASSESSED VAILUE AND TAXABEL ASSESSED VAILUE	2022 MILLAGE DATE.	5.444		2022 MILLAGE BATE	
DESCRIPTION 2022 NET Digest 1 Value Added-Reassessment of Existing Real Property 1 Value Added-Reassessment of Existing Real Property 1 Value Added-Reassessment of Existing Real Property 2023 Net Digest 2023 Net Digest 2022 Millage Rate 2022 Millage Rate 2024 Millage Rate 2024 Millage Rate PPM 3,83,1,147 4,584 PPM Millage Equivalent of Reassessess Value Added 3,883 (RVA/CYD) * PYM Millage Equivalent of Reassessessed Value Added 3,883 (RVA/CYD) * PYM Millage Rate for 2023 3,884 RR - ROLLBACK RATE 4,581 PPM - ME CALCULATION OF PERCENTAGE INCREASE IN PROPERTY TAXES CALCULATION OF PERCENTAGE INCREASE IN PROPERTY TAXES CALCULATION OF PERCENTAGE INCREASE IN PROPERTY TAXES CERTIFICATIONS 1 hereby certify that dumantically calculate the amount of increase in property a taxes that is part of the notice required in O.C.G.A. § 48-5-32.1(c) (2) CERTIFICATIONS 1 hereby certify that the amount indicated above is an accurate accounting of the total net assessed value added by the reassessment of existing real property for the tax year for which this rollback millage rate is being computed. Chairman, Board of Tax Assessors Date 1 hereby certify that the above is a true and correct computation of the rollback millage rate in accordance with O.C.G.A. § 48-5-32.1 for the taxing jurisdiction for tax year 2023 and that the final millage rate set by the authority of this taxing jurisdiction for tax year 2023 is CHCK THE APPROPRIATE PRAGRAPH BELOW THAT APPLIES TO THIS TAXING JURISDICTION If the final millage rate set by the authority of the taxing jurisdiction for tax year 2023 exceeds the rollback rate, I certify that the required advertisements, notices, and public hearings have been conducted in accordance with O.C.G.A. § 48-5-32.1 as evidenced by the attached copies of the published Tive year history and current digest" advertisement and the "Notice of Intent to Increase Taxes" showing the times and places when and where the required public hearings were held, and a copy of the press release provid	DESCRIPTION ABBREVIATION AND ADDRESS PYD 33,851,147 ASSESSMENT of Existing Real Property EVA 6,354,785 Other Net Changes to Taxable Digest CYD 40,083,421 PYDHRVANNAG) 2023 Net Digest CYD 40,083,421 PYDHRVANNAG) 2022 Millage Rate PYM S.444 PYM Millage Equivalent of Reassessed Value Added ME 0.863 (RVA/CYD)* PYM Roilback Millage Rate for 2023 RR - ROLLBACK RATE CALCULATION OF PERCENTAGE INCREASE IN PROPERTY TAXES **REAL PLANNAG** **CALCULATION OF PERCENTAGE INCREASE IN PROPERTY TAXES **REAL PLANNAG** **CALCULATION OF PERCENTAGE INCREASE IN PROPERTY TAXES **REAL PLANNAG** **CALCULATION OF PERCENTAGE INCREASE IN PROPERTY TAXES **REAL PLANNAG** **CALCULATION OF PERCENTAGE INCREASE IN PROPERTY TAXES **REAL PLANNAG** **CALCULATION OF PERCENTAGE INCREASE IN PROPERTY TAXES **REAL PLANNAG** **CALCULATION OF PERCENTAGE INCREASE IN PROPERTY TAXES **REAL PLANNAG** **CALCULATION OF PERCENTAGE INCREASE IN PROPERTY TAXES **REAL PLANNAG** **CALCULATION OF PERCENTAGE INCREASE IN PROPERTY TAXES **REAL PLANNAG** **CALCULATION OF PERCENTAGE INCREASE IN PROPERTY TAXES **REAL PLANNAG** **CALCULATION OF PERCENTAGE INCREASE IN PROPERTY TAXES **REAL PLANNAG** **CALCULATION OF PERCENTAGE INCREASE IN PROPERTY TAXES **REAL PLANNAG** **CALCULATION OF PERCENTAGE INCREASE IN PROPERTY TAXES **ROIlback Millage Rate **A.581 **PVM - ME **CALCULATION OF PERCENTAGE INCREASE IN PROPERTY TAXES **PROPERTY TAXES **PROPERTY TAXES **POLITION OF PERCENTAGE INCREASE IN PROPERTY TAXES **PROPERTY TAXES **PROPERTY TAXES **POLITION OF PERCENTAGE INCREASE IN PROPERTY TAXES **PROPERTY TAXES **POLITION OF PERCENTAGE INCREASE IN PROPERTY TAXES **PROPERTY TAXES **POLITION OF PERCENTAGE INCREASE IN PROPERTY TAXES **PROPERTY TAXES **POLITION OF PERCENTAGE INCREASE IN PROPERTY TAXES **PROPERTY TAXES **POLITION OF PERCENTAGE INCREASE IN PROPERTY TAXES **POLITION OF PERCENTAGE INCREASE IN PROPERTY TAXES **POLITION OF PERCENTAGE INCREASE INCREASE INCREASE INCREASE INCREASE INCREASE INCREASE INCREASE IN	2022 WILLAGE RATE:	5.444		2023 MILLAGE RATE:	5.4
DESCRIPTION 2022 NET Digest 1 Value Added-Reassessment of Existing Real Property 1 Value Added-Reassessment of Existing Real Property 1 Value Added-Reassessment of Existing Real Property 2023 Net Digest 2023 Net Digest 2022 Millage Rate 2022 Millage Rate 2024 Millage Rate 2024 Millage Rate PPM 3,83,1,147 4,584 PPM Millage Equivalent of Reassessess Value Added 3,883 (RVA/CYD) * PYM Millage Equivalent of Reassessessed Value Added 3,883 (RVA/CYD) * PYM Millage Rate for 2023 3,884 RR - ROLLBACK RATE 4,581 PPM - ME CALCULATION OF PERCENTAGE INCREASE IN PROPERTY TAXES CALCULATION OF PERCENTAGE INCREASE IN PROPERTY TAXES CALCULATION OF PERCENTAGE INCREASE IN PROPERTY TAXES CERTIFICATIONS 1 hereby certify that dumantically calculate the amount of increase in property a taxes that is part of the notice required in O.C.G.A. § 48-5-32.1(c) (2) CERTIFICATIONS 1 hereby certify that the amount indicated above is an accurate accounting of the total net assessed value added by the reassessment of existing real property for the tax year for which this rollback millage rate is being computed. Chairman, Board of Tax Assessors Date 1 hereby certify that the above is a true and correct computation of the rollback millage rate in accordance with O.C.G.A. § 48-5-32.1 for the taxing jurisdiction for tax year 2023 and that the final millage rate set by the authority of this taxing jurisdiction for tax year 2023 is CHCK THE APPROPRIATE PRAGRAPH BELOW THAT APPLIES TO THIS TAXING JURISDICTION If the final millage rate set by the authority of the taxing jurisdiction for tax year 2023 exceeds the rollback rate, I certify that the required advertisements, notices, and public hearings have been conducted in accordance with O.C.G.A. § 48-5-32.1 as evidenced by the attached copies of the published Tive year history and current digest" advertisement and the "Notice of Intent to Increase Taxes" showing the times and places when and where the required public hearings were held, and a copy of the press release provid	DESCRIPTION ABBREVIATION AND ADDRESS PYD 33,851,147 ASSESSMENT of Existing Real Property EVA 6,354,785 Other Net Changes to Taxable Digest CYD 40,083,421 PYDHRVANNAG) 2023 Net Digest CYD 40,083,421 PYDHRVANNAG) 2022 Millage Rate PYM S.444 PYM Millage Equivalent of Reassessed Value Added ME 0.863 (RVA/CYD)* PYM Roilback Millage Rate for 2023 RR - ROLLBACK RATE CALCULATION OF PERCENTAGE INCREASE IN PROPERTY TAXES **REAL PLANNAG** **CALCULATION OF PERCENTAGE INCREASE IN PROPERTY TAXES **REAL PLANNAG** **CALCULATION OF PERCENTAGE INCREASE IN PROPERTY TAXES **REAL PLANNAG** **CALCULATION OF PERCENTAGE INCREASE IN PROPERTY TAXES **REAL PLANNAG** **CALCULATION OF PERCENTAGE INCREASE IN PROPERTY TAXES **REAL PLANNAG** **CALCULATION OF PERCENTAGE INCREASE IN PROPERTY TAXES **REAL PLANNAG** **CALCULATION OF PERCENTAGE INCREASE IN PROPERTY TAXES **REAL PLANNAG** **CALCULATION OF PERCENTAGE INCREASE IN PROPERTY TAXES **REAL PLANNAG** **CALCULATION OF PERCENTAGE INCREASE IN PROPERTY TAXES **REAL PLANNAG** **CALCULATION OF PERCENTAGE INCREASE IN PROPERTY TAXES **REAL PLANNAG** **CALCULATION OF PERCENTAGE INCREASE IN PROPERTY TAXES **REAL PLANNAG** **CALCULATION OF PERCENTAGE INCREASE IN PROPERTY TAXES **REAL PLANNAG** **CALCULATION OF PERCENTAGE INCREASE IN PROPERTY TAXES **ROIlback Millage Rate **A.581 **PVM - ME **CALCULATION OF PERCENTAGE INCREASE IN PROPERTY TAXES **PROPERTY TAXES **PROPERTY TAXES **POLITION OF PERCENTAGE INCREASE IN PROPERTY TAXES **PROPERTY TAXES **PROPERTY TAXES **POLITION OF PERCENTAGE INCREASE IN PROPERTY TAXES **PROPERTY TAXES **POLITION OF PERCENTAGE INCREASE IN PROPERTY TAXES **PROPERTY TAXES **POLITION OF PERCENTAGE INCREASE IN PROPERTY TAXES **PROPERTY TAXES **POLITION OF PERCENTAGE INCREASE IN PROPERTY TAXES **PROPERTY TAXES **POLITION OF PERCENTAGE INCREASE IN PROPERTY TAXES **POLITION OF PERCENTAGE INCREASE IN PROPERTY TAXES **POLITION OF PERCENTAGE INCREASE INCREASE INCREASE INCREASE INCREASE INCREASE INCREASE INCREASE IN			CALCULATION OF POLLBA	CK DVIE	
2022 Net Digest PYD 33,851,147 It Value Added-Ressessment of Existing Real Property RVA 6,354,785 Other Net Changes to Taxable Digest NAG (122,511) 2023 Net Digest CYD 40,083,421 (PYD+RVA+NAG) 2022 Millage Rate PYM 5,444 PYM Millage Equivalent of Reassessed Value Added ME 0,863 (RVA)CVD)** PYM Rollback Millage Rate for 2023 RR - ROLLBACK RATE 4,581 PYM - ME CALCULATION OF PERCENTAGE INCREASE IN PROPERTY TAXES CALCULATION OF PERCENTAGE INCREASE IN PROPERTY TAXES Re 2023 Proposed Millage Rate for this Taxing Jurisdiction exceeds Rollback Millage Rate puted above, this section will automatically calculate the amount of increase in property taxes that is part of the notice required in O.C.G.A. § 48-5-32.1(c) (2) CERTIFICATIONS I hereby certify that the amount indicated above is an accurate accounting of the total net assessed value added by the reassessment of existing real property for the tax year for which this rollback millage rate is being computed. Chairman, Board of Tax Assessors Date I hereby certify that the values shown above are an accurate representation of the digest values and exemption amounts for the applicable tax years. Tax Collector or Tax Commissioner Date Thereby certify that the above is a true and correct computation of the rollback millage rate is being computed. Thereby certify that the values shown above are an accurate representation of the digest values and exemption amounts for the applicable tax years. Tax Collector or Tax Commissioner Date Thereby certify that the above is a true and correct computation of the rollback millage rate in accordance with O.C.G.A. § 48-5-32.1 for the taxing jurisdiction for tax year 2023 and that the final millage rate set by the authority of the taxing jurisdiction for tax year 2023 is CHECK THE APPROPRIATE PARAGRAPH BELOW THAT APPLIES TO THIS TAXING JURISDICTION If the final millage rate set by the authority of the taxing jurisdiction for tax year 2023 exceeds the rollback rate, I certify that the required public hearings have been	1 Value Added-Reassessment of Existing Real Property 1 Value Added-Reassessment of Existing Real Property 1 Value Added-Reassessment of Existing Real Property 1 RVA 1 RAG 1 (122.511) 1 (PYD+RVA+NAG) 2023 Net Digest 1 RAG 1 (122.511) 2023 Net Digest 2023 Millage Rate 2023 Millage Rate 2024 Millage Rate 3 PYM 2024 Millage Rate For 2023 3 RR - ROLLBACK RATE 4 .581 4 PYM 3 Realback Millage Rate for 2023 3 RR - ROLLBACK RATE 4 .581 4 PYM - ME 4 Realback Millage Rate for 2023 4 RR - ROLLBACK RATE 4 .581 4 PYM - ME 4 Realback Millage Rate for 1817 Exing jurisdiction exceeds Realback Millage Rate puted above, this section will automatically calculate the amount of increase in property taxes that is part of the notice required in O.C.G.A. 9 48-5-32.1c() (2) CERTIFICATIONS I hereby certify that the amount indicated above is an accurate accounting of the total net assessed value added by the reassessment of existing real property for the tax year for which this rollback millage rate is being computed. Chairman, Board of Tax Assessors Date I hereby certify that the values shown above are an accurate representation of the digest values and exemption amounts for the applicable tax years. Tax Collector or Tax Commissioner Date I hereby certify that the above is a true and correct computation of the rollback millage rate in accordance with O.C.G.A. 5 48-5-32.1 for the taxing jurisdiction for tax year 2023 and that the final millage rate set by the authority of this taxing jurisdiction for tax year 2023 is	DESCRIPTIO	NI .			FORMULA
t Value Added-Reassessment of Existing Real Property Other Net Changes to Taxable Digest NAG (122,511) 2023 Net Digest CYD 40,083,421 (PYD-RVA+NAG) 2022 Millage Rate PYM 5.444 PYM Milage Equivalent of Reassessed Value Added ME 0.863 (RVA/CYD)* PYM Rollback Millage Rate for 2023 RR - ROLLBACK RATE 4.581 PYM - ME CALCULATION OF PERCENTAGE INCREASE IN PROPERTY TAXES The 2023 Proposed Millage Rate for this Taxing Jurisdiction exceeds Rollback Millage Rate puted above, this section will automatically calculate the amount of increase in property taxes that is part of the notice required in O.C.G.A. § 48-5-32.1(c) (2) CERTIFICATIONS I hereby certify that the amount indicated above is an accurate accounting of the total net assessed value added by the reassessment of existing real property for the tax year for which this rollback millage rate is being computed. Chairman, Board of Tax Assessors Date I hereby certify that the values shown above are an accurate representation of the digest values and exemption amounts for the applicable tax years. Tax Collector or Tax Commissioner Date I hereby certify that the values and that the final millage rate set by the authority of the taxing jurisdiction for tax year 2023 and that the final millage rate set by the authority of the taxing jurisdiction for tax year 2023 and 48-5-32.1 as evidenced by the attached copies of the published "Tive year history and current digest" advertisement and the "Notice of Intent to Increase Taxes" showing the times and places when and where the required duplic hearings were held, and a copy of the press release provided to the local media. If the final millage rate set by the authority of the taxing jurisdiction for tax year 2023 and 48-5-32.1 as evidenced by the attached copies of the published "Tive year history and current digest" advertisement and the "Notice of Intent to Increase Taxes" showing the times and places when and where the required public hearings were held, and a copy of the press release provided to the local media.	t Value Added-Reassessment of Existing Real Property Cher Net Changes to Taxable Digest NAG (122,511) PYM 4,088,421 (PYD+RVA+NAG) 2022 Millage Rate PYM S,444 PYM Millage Equivalent of Reassessed Value Added ME 0,863 (RVA/CYD)* PYM Roilback Millage Rate for 2023 RR - ROLLBACK RATE CALCULATION OF PERCENTAGE INCREASE IN PROPERTY TAXES **Real Poper Symposed Millage Rate for this Taxing Jurisdiction exceeds Rollback Millage Rate puted above, this section will automatically calculate the amount of increase in property taxes that is part of the notice required in O.C.G.A. § 48-5-32.1(c) (2) CERTIFICATIONS I hereby certify that the amount indicated above is an accurate accounting of the total net assessed value added by the reassessment of existing real property for the tax year for which this rollback millage rate is being computed. Chairman, Board of Tax Assessors Date I hereby certify that the values shown above are an accurate representation of the digest values and exemption amounts for the applicable tax years. Chairman, Board of Tax Assessors Date I hereby certify that the above is a true and correct computation of the roilback millage rate is being computed. Tax Collector or Tax Commissioner Date Chairman, Board of Tax Assessors Date I hereby certify that the above is a true and correct computation of the roilback millage rate in accordance with O.C.G.A. § 48-5-32.1 for the taxing jurisdiction for tax year 2023 and that the final millage rate set by the authority of the taxing jurisdiction for tax year 2023 is CHECK THE APPROPRIATE PARAGRAPH BELOW THAT APPLES TO THIS TAXING JURISDICTION If the final millage rate set by the authority of the taxing jurisdiction for tax year 2023 exceeds the roilback rate, I certify that the required advertisements, notices, and public hearings where conducted in accordance with O.C.G.A. § 48-5-32.1 as evidenced by the attached copies of the published five year history and current digest "advertisement and the "Notice of Intent to Increase Taxes" showing the time					FORMULA
Other Net Changes to Taxable Digest CYO 40,083,421 (PYD+RVA+NAG) 2023 Net Digest CYO 40,083,421 (PYD+RVA+NAG) 2024 Millage Rate PYM 5,444 PYM Millage Equivalent of Reassessed Value Added ME 0,863 (RVA/CVD)* PYM ME CALCULATION OF PERCENTAGE INCREASE IN PROPERTY TAXE CALCULATION OF PERCENTAGE INCREASE IN PROPERTY TAXE PYM - ME CALCULATION OF PERCENTAGE INCREASE IN PROPERTY TAXE Proposed Millage Rate for this Taxing Jurisdiction exceeds Rollback Millage Rate puted above, this section will automatically calculate the amount of increase in property taxes that is part of the notice required in O.C.G.A. § 48-5-32.1(c) (2) CERTIFICATIONS I hereby certify that the amount indicated above is an accurate accounting of the total net assessed value added by the reassessment of existing real property for the tax year for which this rollback millage rate is being computed. Chairman, Board of Tax Assessors Date I hereby certify that the values shown above are an accurate representation of the digest values and exemption amounts for the applicable tax years. Tax Collector or Tax Commissioner Date I hereby certify that the above is a true and correct computation of the rollback millage rate in accordance with O.C.G.A. § 48-5-32.1 for the taxing jurisdiction for tax year 2023 and that the final millage rate set by the authority of this taxing jurisdiction for tax year 2023 and that the final millage rate set by the authority of the taxing jurisdiction for tax year 2023 and yellockneed by the advertisements, notices, and public hearings have been conducted in accordance with O.C.G.A. § 48-5-32.1 as evidenced by the attached copies of the published "five year history and current digest" advertisement and the "Notice of intent to Increase Taxes" showing the times and places when and where the required public hearings were held, and a copy of the press release provincer of intent to Increase Taxes" showing the times and places when and where the required public hearings were held, and a copy of the press release provin	Other Net Changes to Taxable Digest 2023 Met Digest CYD 40,083,421 (PYD-RVA+NAG) 2022 Millage Rate PYM 5.444 PYM Millage Equivalent of Reassessed Value Added ME 0.863 (RVA/CYD)* PYM - ME CALCULATION OF PERCENTAGE INCREASE IN PROPERTY TAXES Re 2023 Proposed Millage Rate for this Taxing Jurisdiction exceeds Rollback Millage Rate puted above, this section will automatically calculate the amount of increase in property taxes that is part of the notice required in O.C.G.A. § 48-5-32.1(c) (2) CERTIFICATIONS I hereby certify that the amount indicated above is an accurate accounting of the total net assessed value added by the reassessment of existing real property for the tax year for which this rollback millage rate is being computed. Chairman, Board of Tax Assessors Date I hereby certify that the values shown above are an accurate representation of the digest values and exemption amounts for the applicable tax years. Chairman, Board of Tax Assessors Date I hereby certify that the above is a true and correct computation of the rollback millage rate in accordance with O.C.G.A. § 48-5-32.1 for the taxing jurisdiction for tax year 2023 and that the final millage rate set by the authority of this taxing jurisdiction for tax year 2023 is CHCKC THE APPROPRIATE PARAGRAPH BELOW THAT APPLIES TO THIS TAXING JURISDICTION If the final millage rate set by the authority of the taxing jurisdiction for tax year 2023 as evidenced by the attached copies of the published five year history and current digest* advertisement and the "Notice of Intent to Increase Taxes" showing the times and places when and where the required public hearings were held, and a copy of the press release provided to the local media. If the final millage rate set by the authority of the taxing jurisdiction for tax year 2023 does not exceed the rollback rate, I certify that the required advertisement has been published in accordance with O.C.G.A. § 48-5-32 as evidenced by the attached copy of such advertised report.					
2022 Millage Rate PYM 5.444 PYM Millage Equivalent of Reassessed Value Added ME 0.863 (RVA/CVD)* PYM Rollback Millage Rate for 2023 RR - ROLLBACK RATE 4.581 PYM - ME CALCULATION OF PERCENTAGE INCREASE IN PROPERTY TAXES TO ALCULATION OF TAXES IN TAXE	2023 Millage Rate PYM 5.444 PYM 5.444 PYM 6.083,421 PYM-MGI PYM 5.444 PYM 5.444 PYM 7.444 PYM 7.444 PYM 7.444 PYM 7.444 PYM 7.444 PYM 8.0.863 PYM-MGI PYM 8.0.863 PYM-MGI PYM 8.0.863 PYM-MGI PYM 8.0.863 PYM-MGI PYM-					
2022 Millage Rate PYM S.444 PYM Millage Equivalent of Reassessed Value Added ME 0.863 (RVA/CVD)* PYM Rollback Millage Rate for 2023 RR - ROLLBACK RATE 4.581 PYM - ME CALCULATION OF PERCENTAGE INCREASE IN PROPERTY TAXES he 2023 Proposed Millage Rate for this Taxing Jurisdiction exceeds Rollback Millage Rate puted above, this section will automatically calculate the amount of increase in property taxes that is part of the notice required in O.C.G.A. § 48-5-32.1(c) (2) CERTIFICATIONS I hereby certify that the amount indicated above is an accurate accounting of the total net assessed value added by the reassessment of existing real property for the tax year for which this rollback millage rate is being computed. Chairman, Board of Tax Assessors Date I hereby certify that the values shown above are an accurate representation of the digest values and exemption amounts for the applicable tax years. Tax Collector or Tax Commissioner Date I hereby certify that the above is a true and correct computation of the rollback millage rate in accordance with O.C.G.A. § 48-5-32.1 for the taxing jurisdiction for tax year 2023 a rule that the final millage rate set by the authority of this taxing jurisdiction for tax year 2023 is CHECK THE APPROPRIATE PARAGRAPH BELOW THAT APPLIES TO THIS TAXING JURISDICTION If the final millage rate set by the authority of the taxing jurisdiction for tax year 2023 exceeds the rollback rate, I certify that the required advertisements, optices, and published "five year history and current digest" advertisement and the O.C.G.A. § 48-5-32 as evidenced If the final millage rate set by the authority of the taxing jurisdiction for tax year 2023 does not exceed the rollback rate, I certify that the required "five year history and current digest" advertisement and the O.C.G.A. § 48-5-32 as evidenced	2022 Millage Rate PYM 5.444 PYM Milage Equivalent of Reassessed Value Added ME 0.363 (RVA/CYD)* PYM Rollback Millage Rate for 2023 RR - ROLLBACK RATE 4.581 PYM - ME CALCULATION OF PERCENTAGE INCREASE IN PROPERTY TAXES CALCULATION OF PERCENTAGE INCREASE IN PROPERTY TAXES P2023 Proposed Milage Rate for this Taxing Jurisdiction exceeds Rollback Millage Rate puted above, this section will automatically calculate the amount of increase in property taxes that is part of the notice required in O.C.G.A. 5 48-5-32.1(c) (2) CERTIFICATIONS I hereby certify that the amount indicated above is an accurate accounting of the total net assessed value added by the reassessment of existing real property for the tax year for which this rollback millage rate is being computed. Chairman, Board of Tax Assessors Date I hereby certify that the values shown above are an accurate representation of the digest values and exemption amounts for the applicable tax years. Tax Collector or Tax Commissioner Date I hereby certify that the above is a true and correct computation of the rollback millage rate in accordance with O.C.G.A. 5 48-5-32.1 for the taxing jurisdiction for tax year 2023 and that the Pinal millage rate by the authority of the taxing indication for tax year 2023 exceeds the rollback rate, I certify that the required advertisements, notices, and public hearings have been conducted in accordance with O.C.G.A. 5 48-5-32 as evidenced by the attached copies of the published "five year history and current digest" advertisement and the "Notice of Intent to Increase Faxes" showing the times and places when and where the required public hearings were held, and a copy of the press release provided to lace in the tertify that the required "five year history and current digest" advertisement has been published in accordance with O.C.G.A. 5 48-5-32 as evidenced by the attached copy of such advertised report.				1 1	(PVD+P\/A+NAG)
Millage Equivalent of Reassessed Value Added RR - ROLLBACK RATE ROIlback Millage Rate for 2023 RR - ROLLBACK RATE A.581 PYM - ME CALCULATION OF PERCENTAGE INCREASE IN PROPERTY TAXES the 2023 Proposed Millage Rate for this Taxing Jurisdiction exceeds Rollback Millage Rate puted above, this section will automatically calculate the amount of increase in property taxes that is part of the notice required in O.C.G.A. § 48-5-32.1(c) (2) CERTIFICATIONS I hereby certify that the amount indicated above is an accurate accounting of the total net assessed value added by the reassessment of existing real property for the tax year for which this rollback millage rate is being computed. Chairman, Board of Tax Assessors Date I hereby certify that the values shown above are an accurate representation of the digest values and exemption amounts for the applicable tax years. Tax Collector or Tax Commissioner Date I hereby certify that the above is a true and correct computation of the rollback millage rate in accordance with O.C.G.A. § 48-5-32.1 for the taxing jurisdiction for tax year 2023 and that the final millage rate set by the authority of this taxing jurisdiction for tax year 2023 is CHECK THE APPROPRIATE PARAGRAPH BELOW THAT APPLIES TO THIS TAXING JURISDICTION If the final millage rate set by the authority of the taxing jurisdiction for tax year 2023 exceeds the rollback rate, I certify that the required advertisements, notices, and public hearings have been conducted in accordance with O.C.G.A. § 48-5-32.1 as evidenced by the attached copies of the published "five year history and current digest" advertisement and the "Notice of Intent to Increase Taxes" showing the times and places when and where the required public hearings were held, and a copy of the press release provided to the local media. If the final millage rate set by the authority of the taxing jurisdiction for tax year 2023 does not exceed the rollback rate, I certify that the required willow. C.G.A. § 48-5-32 as evidenced	Millage Equivalent of Reassessed Value Added RR - ROLLBACK RATE ALSBI PYM - ME CALCULATION OF PERCENTAGE INCREASE IN PROPERTY TAXES The 2023 Proposed Millage Rate for this Taxing Jurisdiction exceeds Rollback Millage Rate puted above, this section will automatically calculate the amount of increase in property taxes that is part of the notice required in O.C.G.A. § 48-5-32.1(c) (2) CERTIFICATIONS I hereby certify that the amount indicated above is an accurate accounting of the total net assessed value added by the reassessment of existing real property for the tax year for which this rollback millage rate is being computed. Chairman, Board of Tax Assessors Date I hereby certify that the values shown above are an accurate representation of the digest values and exemption amounts for the applicable tax years. Tax Collector or Tax Commissioner Date I hereby certify that the above is a true and correct computation of the rollback millage rate in accordance with O.C.G.A. § 48-5-32.1 for the taxing jurisdiction for tax year 2023 and that the final millage rate set by the authority of this taxing jurisdiction for tax year 2023 is CHECK THE APPROPRIATE PARAGRAPH BELOW THAT APPLIES TO THIS TAXING JURISDICTION If the final millage rate set by the authority of the taxing jurisdiction for tax year 2023 exceeds the rollback rate, I certify that the required advertisements, notices, and public hearings have been conducted in accordance with O.C.G.A. § 48-5-32 and 48-5-32.1 as evidenced by the attached copies of the published "five year history and current digest" advertisement and the "Notice of Intent to Increase Taxes" showing the times and places when and where the required public hearings were held, and a copy of the press release provided to the local media. If the final millage rate set by the authority of the taxing jurisdiction for tax year 2023 does not exceed the rollback rate, I certify that the requi	2023 NCC DIS	CSt	CID	40,083,421	(FIDHIVAHIAG)
Millage Equivalent of Reassessed Value Added RR - ROLLBACK RATE ROIlback Millage Rate for 2023 RR - ROLLBACK RATE A.581 PYM - ME CALCULATION OF PERCENTAGE INCREASE IN PROPERTY TAXES the 2023 Proposed Millage Rate for this Taxing Jurisdiction exceeds Rollback Millage Rate puted above, this section will automatically calculate the amount of increase in property taxes that is part of the notice required in O.C.G.A. § 48-5-32.1(c) (2) CERTIFICATIONS I hereby certify that the amount indicated above is an accurate accounting of the total net assessed value added by the reassessment of existing real property for the tax year for which this rollback millage rate is being computed. Chairman, Board of Tax Assessors Date I hereby certify that the values shown above are an accurate representation of the digest values and exemption amounts for the applicable tax years. Tax Collector or Tax Commissioner Date I hereby certify that the above is a true and correct computation of the rollback millage rate in accordance with O.C.G.A. § 48-5-32.1 for the taxing jurisdiction for tax year 2023 and that the final millage rate set by the authority of this taxing jurisdiction for tax year 2023 is CHECK THE APPROPRIATE PARAGRAPH BELOW THAT APPLIES TO THIS TAXING JURISDICTION If the final millage rate set by the authority of the taxing jurisdiction for tax year 2023 exceeds the rollback rate, I certify that the required advertisements, notices, and public hearings have been conducted in accordance with O.C.G.A. § 48-5-32.1 as evidenced by the attached copies of the published "five year history and current digest" advertisement and the "Notice of Intent to Increase Taxes" showing the times and places when and where the required public hearings were held, and a copy of the press release provided to the local media. If the final millage rate set by the authority of the taxing jurisdiction for tax year 2023 does not exceed the rollback rate, I certify that the required willow. C.G.A. § 48-5-32 as evidenced	Millage Equivalent of Reassessed Value Added RR - ROLLBACK RATE ROLLBACK RATE CALCULATION OF PERCENTAGE INCREASE IN PROPERTY TAXES To proposed Millage Rate for this Taxing Jurisdiction exceeds Rollback Millage Rate puted above, this section will automatically calculate the amount of increase in property taxes that is part of the notice required in O.C.G.A. § 48-5-32.1(c) (2) CERTIFICATIONS I hereby certify that the amount indicated above is an accurate accounting of the total net assessed value added by the reassessment of existing real property for the tax year for which this rollback millage rate is being computed. Chairman, Board of Tax Assessors Date I hereby certify that the values shown above are an accurate representation of the digest values and exemption amounts for the applicable tax years. Tax Collector or Tax Commissioner Date I hereby certify that the above is a true and correct computation of the rollback millage rate in accordance with O.C.G.A. § 48-5-32.1 for the taxing jurisdiction for tax year 2023 and that the final millage rate set by the authority of this taxing jurisdiction for tax year 2023 and that the final millage rate set by the authority of the taxing jurisdiction for tax year 2023 and that the final millage rate set by the authority of the taxing jurisdiction for tax year 2023 exceeds the rollback rate, I certify that the required advertisements, notices, and public hearings have been conducted in accordance with O.C.G.A. § 48-5-32 and 48-5-32.1 as evidenced by the attached copies of the published "five year history and current digest" advertisement and the "Notice of Intent to Increase Taxes" showing the times and places when and where the required public hearings were held, and a copy of the press release provided to the local media. If the final millage rate set by the authority of the taxing jurisdiction for tax year 2	2022 Millage F	Rate	PYM	5 444	PYM
Rollback Millage Rate for 2023 RR - ROLLBACK RATE CALCULATION OF PERCENTAGE INCREASE IN PROPERTY TAXES Re 2023 Proposed Millage Rate for this Taxing Jurisdiction exceeds Rollback Millage Rate puted above, this section will automatically calculate the amount of increase in property taxes that is part of the notice required in O.C.G.A. § 48-5-32.1(c) (2) CERTIFICATIONS I hereby certify that the amount indicated above is an accurate accounting of the total net assessed value added by the reassessment of existing real property for the tax year for which this rollback millage rate is being computed. Chairman, Board of Tax Assessors Date I hereby certify that the values shown above are an accurate representation of the digest values and exemption amounts for the applicable tax years. Tax Collector or Tax Commissioner Date I hereby certify that the above is a true and correct computation of the rollback millage rate in accordance with O.C.G.A. § 48-5-32.1 for the taxing jurisdiction for tax year 2023 and that the final millage rate set by the authority of this taxing jurisdiction for tax year 2023 is CHECK THE APPROPRIATE PARAGRAPH BELOW THAT APPLIES TO THIS TAXING JURISDICTION If the final millage rate set by the authority of the taxing jurisdiction for tax year 2023 exceeds the rollback rate, I certify that the required advertisements, notices, and public hearings have been conducted in accordance with O.C.G.A. § 48-5-32 and 48-5-32.1 as evidenced by the attended copies of the published "in year lost of the taxing jurisdiction for tax year 2023 does not exceed the rollback rate, I certify that the required public hearings were held, and a copy of the press release provided to the local media. If the final millage rate set by the authority of the taxing jurisdiction for tax year 2023 does not exceed the rollback rate, I certify that the required "five year history and current digest" advertisement and the "Notice and in the required and vertisement history and current digest" advertisement and t	Rollback Millage Rate for 2023 RR - ROLLBACK RATE 4,581 PYM - ME CALCULATION OF PERCENTAGE INCREASE IN PROPERTY TAXES he 2023 Proposed Millage Rate for this Taxing Jurisdiction exceeds Rollback Millage Rate puted above, this section will automatically calculate the amount of increase in property taxes that is part of the notice required in O.C.G.A. § 48-5-32.1(c) (2) CERTIFICATIONS I hereby certify that the amount indicated above is an accurate accounting of the total net assessed value added by the reassessment of existing real property for the tax year for which this rollback millage rate is being computed. Chairman, Board of Tax Assessors Date I hereby certify that the values shown above are an accurate representation of the digest values and exemption amounts for the applicable tax years. Tax Collector or Tax Commissioner Date I hereby certify that the above is a true and correct computation of the rollback millage rate in accordance with O.C.G.A. § 48-5-32.1 for the taxing jurisdiction for tax year 2023 and that the final millage rate set by the authority of this taxing jurisdiction for tax year 2023 and that the final millage rate set by the authority of this taxing jurisdiction for tax year 2023 and that the final millage rate set by the authority of this taxing jurisdiction for tax year 2023 and that the final millage rate set by the authority of the taxing jurisdiction for tax year 2023 exceeds the rollback rate, I certify that the required advertisements, notices, and public hearings have been conducted in accordance with O.C.G.A. § 48-5-32 and 48-5-32.1 as evidenced by the attached copies of the published "five year history and current digest" advertisement and the "Notice of Intent to Increase Taxes" showing the times and places when and where the required public hearings were held, and a copy of the press release provided to the local media. If the final millage rate set by the authority of the taxing jurisdiction for tax year 2023 does not exceed the rollback rate, I certify that the re					
CALCULATION OF PERCENTAGE INCREASE IN PROPERTY TAXES the 2023 Proposed Millage Rate for this Taxing Jurisdiction exceeds Rollback Millage Rate puted above, this section will automatically calculate the amount of increase in property taxes that is part of the notice required in O.C.G.A. § 48-5-32.1(c) (2) CERTIFICATIONS I hereby certify that the amount indicated above is an accurate accounting of the total net assessed value added by the reassessment of existing real property for the tax year for which this rollback millage rate is being computed. Chairman, Board of Tax Assessors Date I hereby certify that the values shown above are an accurate representation of the digest values and exemption amounts for the applicable tax years. Tax Collector or Tax Commissioner Date I hereby certify that the above is a true and correct computation of the rollback millage rate in accordance with O.C.G.A. § 48-5-32.1 for the taxing jurisdiction for tax year 2023 and that the final millage rate set by the authority of this taxing jurisdiction for tax year 2023 asceeds the rollback rate, lettly that the required advertisements, notices, and public hearings have been conducted in accordance with O.C.G.A. § 48-5-32 and 48-5-32.1 as evidenced by the attached copies of the published "five year history and current digest" advertisement and the "Notice of Intent to Increase Taxes" showing the times and places when and where the required public hearings were held, and a copy of the press release provided to the local media. If the final millage rate set by the authority of the taxing jurisdiction for tax year 2023 does not exceed the rollback rate, I certify that the required "five year history and current digest" advertisement has been published in accordance with O.C.G.A. § 48-5-32 as evidenced	CALCULATION OF PERCENTAGE INCREASE IN PROPERTY TAXES he 2023 Proposed Millage Rate for this Taxing Jurisdiction exceeds Rollback Millage Rate putted above, this section will automatically calculate the amount of increase in property taxes that is part of the notice required in O.C.G.A. § 48-5-32.1(c) (2) CERTIFICATIONS I hereby certify that the amount indicated above is an accurate accounting of the total net assessed value added by the reassessment of existing real property for the tax year for which this rollback millage rate is being computed. Chairman, Board of Tax Assessors Date I hereby certify that the values shown above are an accurate representation of the digest values and exemption amounts for the applicable tax years. Tax Collector or Tax Commissioner Date I hereby certify that the above is a true and correct computation of the rollback millage rate in accordance with O.C.G.A. § 48-5-32.1 for the taxing jurisdiction for tax year 2023 and that the final millage rate set by the authority of this taxing jurisdiction for tax year 2023 is CHECK THE APPROPRIATE PARAGRAPH BELOW THAT APPLIES TO THIS TAXING JURISDICTION If the final millage rate set by the authority of the taxing jurisdiction for tax year 2023 exceeds the rollback rate, I certify that the required advertisements, notices, and public hearings have been conducted in accordance with O.C.G.A. § 48-5-32 and 48-5-32.1 as evidenced by the attached copies of the published "five year history and current digest" advertisement and the "Notice Than to Increase arease" showing the times and places when and where the required public hearings were held, and a copy of the press release provided to the local media. If the final millage rate set by the authority of the taxing jurisdiction for tax year 2023 does not exceed the rollback rate, I certify that the required "five year history and current digest" advertisement and the "Notice Intent to Increase Taxes" showing the times and places when and where the required public hearings were held, and					, , ,
CERTIFICATIONS I hereby certify that the amount indicated above is an accurate accounting of the total net assessed value added by the reassessment of existing real property for the tax year for which this rollback millage rate is being computed. Chairman, Board of Tax Assessors Date I hereby certify that the values shown above are an accurate representation of the digest values and exemption amounts for the applicable tax years. I hereby certify that the above is a true and correct computation of the rollback millage rate in accordance with O.C.G.A. § 48-5-32.1 for the taxing jurisdiction for tax year 2023 and that the final millage rate set by the authority of this taxing jurisdiction for tax year 2023 is	I hereby certify that the amount indicated above is an accurate accounting of the total net assessed value added by the reassessment of existing real property for the tax year for which this rollback millage rate is being computed. Chairman, Board of Tax Assessors Date I hereby certify that the values shown above are an accurate representation of the digest values and exemption amounts for the applicable tax years. Tax Collector or Tax Commissioner Date I hereby certify that the above is a true and correct computation of the rollback millage rate in accordance with O.C.G.A. § 48-5-32.1 for the taxing jurisdiction for tax year 2023 and that the final millage rate set by the authority of this taxing jurisdiction for tax year 2023 is CHECK THE APPROPRIATE PARAGRAPH BELOW THAT APPLIES TO THIS TAXING JURISDICTION If the final millage rate set by the authority of the taxing jurisdiction for tax year 2023 exceeds the rollback rate, I certify that the required advertisements, notices, and public hearings have been conducted in accordance with O.C.G.A. § 48-5-32.1 as evidenced by the attached copies of the published "five year history and current digest" advertisement and the "Notice of Intent to Increase Taxes" showing the times and places when and where the required public hearings were held, and a copy of the press release provided to the local media. If the final millage rate set by the authority of the taxing jurisdiction for tax year 2023 does not exceed the rollback rate, I certify that the required "five year history and current digest" advertisement has been published in accordance with O.C.G.A. § 48-5-32 as evidenced by the attached copy of such advertised report.	,	•	•		5.4
I hereby certify that the amount indicated above is an accurate accounting of the total net assessed value added by the reassessment of existing real property for the tax year for which this rollback millage rate is being computed. Chairman, Board of Tax Assessors Date I hereby certify that the values shown above are an accurate representation of the digest values and exemption amounts for the applicable tax years. Tax Collector or Tax Commissioner Date I hereby certify that the above is a true and correct computation of the rollback millage rate in accordance with O.C.G.A. § 48-5-32.1 for the taxing jurisdiction for tax year 2023 and that the final millage rate set by the authority of this taxing jurisdiction for tax year 2023 is	I hereby certify that the amount indicated above is an accurate accounting of the total net assessed value added by the reassessment of existing real property for the tax year for which this rollback millage rate is being computed. Chairman, Board of Tax Assessors Date I hereby certify that the values shown above are an accurate representation of the digest values and exemption amounts for the applicable tax years. Tax Collector or Tax Commissioner Date I hereby certify that the above is a true and correct computation of the rollback millage rate in accordance with O.C.G.A. § 48-5-32.1 for the taxing jurisdiction for tax year 2023 and that the final millage rate set by the authority of this taxing jurisdiction for tax year 2023 is CHECK THE APPROPRIATE PARAGRAPH BELOW THAT APPLIES TO THIS TAXING JURISDICTION If the final millage rate set by the authority of the taxing jurisdiction for tax year 2023 exceeds the rollback rate, I certify that the required advertisements, notices, and public hearings have been conducted in accordance with O.C.G.A. § 48-5-32 and 48-5-32.1 as evidenced by the attached copies of the published "five year history and current digest" advertisement and the "Notice of Intent to Increase Taxes" showing the times and places when and where the required public hearings were held, and a copy of the press release provided to the local media. If the final millage rate set by the authority of the taxing jurisdiction for tax year 2023 does not exceed the rollback rate, I certify that the required "five year history and current digest" advertisement has been published in accordance with O.C.G.A. § 48-5-32 as evidenced by the attached copy of such advertised report.	taxes that is part of th	e notice required in O.C.G.A.	§ 48-5-32.1(c) (2)	Percentage Tax Increase	18.84
I hereby certify that the amount indicated above is an accurate accounting of the total net assessed value added by the reassessment of existing real property for the tax year for which this rollback millage rate is being computed. Chairman, Board of Tax Assessors Date I hereby certify that the values shown above are an accurate representation of the digest values and exemption amounts for the applicable tax years. Tax Collector or Tax Commissioner Date I hereby certify that the above is a true and correct computation of the rollback millage rate in accordance with O.C.G.A. § 48-5-32.1 for the taxing jurisdiction for tax year 2023 and that the final millage rate set by the authority of this taxing jurisdiction for tax year 2023 is	I hereby certify that the amount indicated above is an accurate accounting of the total net assessed value added by the reassessment of existing real property for the tax year for which this rollback millage rate is being computed. Chairman, Board of Tax Assessors Date I hereby certify that the values shown above are an accurate representation of the digest values and exemption amounts for the applicable tax years. Tax Collector or Tax Commissioner Date I hereby certify that the above is a true and correct computation of the rollback millage rate in accordance with O.C.G.A. § 48-5-32.1 for the taxing jurisdiction for tax year 2023 and that the final millage rate set by the authority of this taxing jurisdiction for tax year 2023 is CHECK THE APPROPRIATE PARAGRAPH BELOW THAT APPLIES TO THIS TAXING JURISDICTION If the final millage rate set by the authority of the taxing jurisdiction for tax year 2023 exceeds the rollback rate, I certify that the required advertisements, notices, and public hearings have been conducted in accordance with O.C.G.A. § 48-5-32 and 48-5-32.1 as evidenced by the attached copies of the published "five year history and current digest" advertisement and the "Notice of Intent to Increase Taxes" showing the times and places when and where the required public hearings were held, and a copy of the press release provided to the local media. If the final millage rate set by the authority of the taxing jurisdiction for tax year 2023 does not exceed the rollback rate, I certify that the required "five year history and current digest" advertisement has been published in accordance with O.C.G.A. § 48-5-32 as evidenced by the attached copy of such advertised report.					
Tax Collector or Tax Commissioner I hereby certify that the values shown above are an accurate representation of the digest values and exemption amounts for the applicable tax years. Tax Collector or Tax Commissioner Date I hereby certify that the above is a true and correct computation of the rollback millage rate in accordance with O.C.G.A. § 48-5-32.1 for the taxing jurisdiction for tax year 2023 and that the final millage rate set by the authority of this taxing jurisdiction for tax year 2023 is CHECK THE APPROPRIATE PARAGRAPH BELOW THAT APPLIES TO THIS TAXING JURISDICTION If the final millage rate set by the authority of the taxing jurisdiction for tax year 2023 exceeds the rollback rate, I certify that the required advertisements, notices, and public hearings have been conducted in accordance with O.C.G.A. §§ 48-5-32.1 as evidenced by the attached copies of the published "five year history and current digest" advertisement and the "Notice of Intent to Increase Taxes" showing the times and places when and where the required public hearings were held, and a copy of the press release provided to the local media. If the final millage rate set by the authority of the taxing jurisdiction for tax year 2023 does not exceed the rollback rate, I certify that the required "five year history and current digest" advertisement has been published in accordance with O.C.G.A. § 48-5-32 as evidenced	Chairman, Board of Tax Assessors Date I hereby certify that the values shown above are an accurate representation of the digest values and exemption amounts for the applicable tax years. Tax Collector or Tax Commissioner Date I hereby certify that the above is a true and correct computation of the rollback millage rate in accordance with O.C.G.A. § 48-5-32.1 for the taxing jurisdiction for tax year 2023 and that the final millage rate set by the authority of this taxing jurisdiction for tax year 2023 is			CERTIFICATIONS		
I hereby certify that the values shown above are an accurate representation of the digest values and exemption amounts for the applicable tax years. Tax Collector or Tax Commissioner Date I hereby certify that the above is a true and correct computation of the rollback millage rate in accordance with O.C.G.A. § 48-5-32.1 for the taxing jurisdiction for tax year 2023 and that the final millage rate set by the authority of this taxing jurisdiction for tax year 2023 is CHECK THE APPROPRIATE PARAGRAPH BELOW THAT APPLIES TO THIS TAXING JURISDICTION If the final millage rate set by the authority of the taxing jurisdiction for tax year 2023 exceeds the rollback rate, I certify that the required advertisements, notices, and public hearings have been conducted in accordance with O.C.G.A. § 48-5-32 and 48-5-32.1 as evidenced by the attached copies of the published "five year history and current digest" advertisement and the "Notice of Intent to Increase Taxes" showing the times and places when and where the required public hearings were held, and a copy of the press release provided to the local media. If the final millage rate set by the authority of the taxing jurisdiction for tax year 2023 does not exceed the rollback rate, I certify that the required "five year history and current digest" advertisement has been published in accordance with O.C.G.A. § 48-5-32 as evidenced	I hereby certify that the values shown above are an accurate representation of the digest values and exemption amounts for the applicable tax years. Tax Collector or Tax Commissioner Date I hereby certify that the above is a true and correct computation of the rollback millage rate in accordance with O.C.G.A. § 48-5-32.1 for the taxing jurisdiction for tax year 2023 and that the final millage rate set by the authority of this taxing jurisdiction for tax year 2023 is CHECK THE APPROPRIATE PARAGRAPH BELOW THAT APPLIES TO THIS TAXING JURISDICTION If the final millage rate set by the authority of the taxing jurisdiction for tax year 2023 exceeds the rollback rate, I certify that the required advertisements, notices, and public hearings have been conducted in accordance with O.C.G.A. §§ 48-5-32 and 48-5-32.1 as evidenced by the attached copies of the published "five year history and current digest" advertisement and the "Notice of Intent to Increase Taxes" showing the times and places when and where the required public hearings were held, and a copy of the press release provided to the local media. If the final millage rate set by the authority of the taxing jurisdiction for tax year 2023 does not exceed the rollback rate, I certify that the required "five year history and current digest" advertisement has been published in accordance with O.C.G.A. § 48-5-32 as evidenced by the attached copy of such advertised report.	I hereby certify that th				reassessment of existing real
I hereby certify that the values shown above are an accurate representation of the digest values and exemption amounts for the applicable tax years. Tax Collector or Tax Commissioner Date I hereby certify that the above is a true and correct computation of the rollback millage rate in accordance with O.C.G.A. § 48-5-32.1 for the taxing jurisdiction for tax year 2023 and that the final millage rate set by the authority of this taxing jurisdiction for tax year 2023 is CHECK THE APPROPRIATE PARAGRAPH BELOW THAT APPLIES TO THIS TAXING JURISDICTION If the final millage rate set by the authority of the taxing jurisdiction for tax year 2023 exceeds the rollback rate, I certify that the required advertisements, notices, and public hearings have been conducted in accordance with O.C.G.A. § 48-5-32 and 48-5-32.1 as evidenced by the attached copies of the published "five year history and current digest" advertisement and the "Notice of Intent to Increase Taxes" showing the times and places when and where the required public hearings were held, and a copy of the press release provided to the local media. If the final millage rate set by the authority of the taxing jurisdiction for tax year 2023 does not exceed the rollback rate, I certify that the required "five year history and current digest" advertisement has been published in accordance with O.C.G.A. § 48-5-32 as evidenced	I hereby certify that the values shown above are an accurate representation of the digest values and exemption amounts for the applicable tax years. Tax Collector or Tax Commissioner Date I hereby certify that the above is a true and correct computation of the rollback millage rate in accordance with O.C.G.A. § 48-5-32.1 for the taxing jurisdiction for tax year 2023 and that the final millage rate set by the authority of this taxing jurisdiction for tax year 2023 is CHECK THE APPROPRIATE PARAGRAPH BELOW THAT APPLIES TO THIS TAXING JURISDICTION If the final millage rate set by the authority of the taxing jurisdiction for tax year 2023 exceeds the rollback rate, I certify that the required advertisements, notices, and public hearings have been conducted in accordance with O.C.G.A. §§ 48-5-32 and 48-5-32.1 as evidenced by the attached copies of the published "five year history and current digest" advertisement and the "Notice of Intent to Increase Taxes" showing the times and places when and where the required public hearings were held, and a copy of the press release provided to the local media. If the final millage rate set by the authority of the taxing jurisdiction for tax year 2023 does not exceed the rollback rate, I certify that the required "five year history and current digest" advertisement has been published in accordance with O.C.G.A. § 48-5-32 as evidenced by the attached copy of such advertised report.					
Tax Collector or Tax Commissioner Date I hereby certify that the above is a true and correct computation of the rollback millage rate in accordance with O.C.G.A. § 48-5-32.1 for the taxing jurisdiction for tax year 2023 and that the final millage rate set by the authority of this taxing jurisdiction for tax year 2023 is CHECK THE APPROPRIATE PARAGRAPH BELOW THAT APPLIES TO THIS TAXING JURISDICTION If the final millage rate set by the authority of the taxing jurisdiction for tax year 2023 exceeds the rollback rate, I certify that the required advertisements, notices, and public hearings have been conducted in accordance with O.C.G.A. §§ 48-5-32 and 48-5-32.1 as evidenced by the attached copies of the published "five year history and current digest" advertisement and the "Notice of Intent to Increase Taxes" showing the times and places when and where the required public hearings were held, and a copy of the press release provided to the local media. If the final millage rate set by the authority of the taxing jurisdiction for tax year 2023 does not exceed the rollback rate, I certify that the required "five year history and current digest" advertisement has been published in accordance with O.C.G.A. § 48-5-32 as evidenced	I hereby certify that the above is a true and correct computation of the rollback millage rate in accordance with O.C.G.A. § 48-5-32.1 for the taxing jurisdiction for tax year 2023 and that the final millage rate set by the authority of this taxing jurisdiction for tax year 2023 is		Chairman, Board of Tax Ass	essors	Date	
I hereby certify that the above is a true and correct computation of the rollback millage rate in accordance with O.C.G.A. § 48-5-32.1 for the taxing jurisdiction for tax year 2023 and that the final millage rate set by the authority of this taxing jurisdiction for tax year 2023 is	I hereby certify that the above is a true and correct computation of the rollback millage rate in accordance with O.C.G.A. § 48-5-32.1 for the taxing jurisdiction for tax year 2023 and that the final millage rate set by the authority of this taxing jurisdiction for tax year 2023 is	I hereby certify that t	ne values shown above are a	n accurate representation of the o	digest values and exemption amour	its for the applicable tax years.
I hereby certify that the above is a true and correct computation of the rollback millage rate in accordance with O.C.G.A. § 48-5-32.1 for the taxing jurisdiction for tax year 2023 and that the final millage rate set by the authority of this taxing jurisdiction for tax year 2023 is	I hereby certify that the above is a true and correct computation of the rollback millage rate in accordance with O.C.G.A. § 48-5-32.1 for the taxing jurisdiction for tax year 2023 and that the final millage rate set by the authority of this taxing jurisdiction for tax year 2023 is					
jurisdiction for tax year 2023 and that the final millage rate set by the authority of this taxing jurisdiction for tax year 2023 is	jurisdiction for tax year 2023 and that the final millage rate set by the authority of this taxing jurisdiction for tax year 2023 is		Tax Collector or Tax Commis	ssioner	Date	
CHECK THE APPROPRIATE PARAGRAPH BELOW THAT APPLIES TO THIS TAXING JURISDICTION If the final millage rate set by the authority of the taxing jurisdiction for tax year 2023 exceeds the rollback rate, I certify that the required advertisements, notices, and public hearings have been conducted in accordance with O.C.G.A. §§ 48-5-32 and 48-5-32.1 as evidenced by the attached copies of the published "five year history and current digest" advertisement and the "Notice of Intent to Increase Taxes" showing the times and places when and where the required public hearings were held, and a copy of the press release provided to the local media. If the final millage rate set by the authority of the taxing jurisdiction for tax year 2023 does not exceed the rollback rate, I certify that the required "five year history and current digest" advertisement has been published in accordance with O.C.G.A. § 48-5-32 as evidenced	CHECK THE APPROPRIATE PARAGRAPH BELOW THAT APPLIES TO THIS TAXING JURISDICTION If the final millage rate set by the authority of the taxing jurisdiction for tax year 2023 exceeds the rollback rate, I certify that the required advertisements, notices, and public hearings have been conducted in accordance with O.C.G.A. §§ 48-5-32 and 48-5-32.1 as evidenced by the attached copies of the published "five year history and current digest" advertisement and the "Notice of Intent to Increase Taxes" showing the times and places when and where the required public hearings were held, and a copy of the press release provided to the local media. If the final millage rate set by the authority of the taxing jurisdiction for tax year 2023 does not exceed the rollback rate, I certify that the required "five year history and current digest" advertisement has been published in accordance with O.C.G.A. § 48-5-32 as evidenced by the attached copy of such advertised report.				=	
If the final millage rate set by the authority of the taxing jurisdiction for tax year 2023 exceeds the rollback rate, I certify that the required advertisements, notices, and public hearings have been conducted in accordance with O.C.G.A. §§ 48-5-32 and 48-5-32.1 as evidenced by the attached copies of the published "five year history and current digest" advertisement and the "Notice of Intent to Increase Taxes" showing the times and places when and where the required public hearings were held, and a copy of the press release provided to the local media. If the final millage rate set by the authority of the taxing jurisdiction for tax year 2023 does not exceed the rollback rate, I certify that the required "five year history and current digest" advertisement has been published in accordance with O.C.G.A. § 48-5-32 as evidenced	If the final millage rate set by the authority of the taxing jurisdiction for tax year 2023 exceeds the rollback rate, I certify that the required advertisements, notices, and public hearings have been conducted in accordance with O.C.G.A. §§ 48-5-32 and 48-5-32.1 as evidenced by the attached copies of the published "five year history and current digest" advertisement and the "Notice of Intent to Increase Taxes" showing the times and places when and where the required public hearings were held, and a copy of the press release provided to the local media. If the final millage rate set by the authority of the taxing jurisdiction for tax year 2023 does not exceed the rollback rate, I certify that the required "five year history and current digest" advertisement has been published in accordance with O.C.G.A. § 48-5-32 as evidenced by the attached copy of such advertised report.	jurisdiction for t	•			
advertisements, notices, and public hearings have been conducted in accordance with O.C.G.A. §§ 48-5-32 and 48-5-32.1 as evidenced by the attached copies of the published "five year history and current digest" advertisement and the "Notice of Intent to Increase Taxes" showing the times and places when and where the required public hearings were held, and a copy of the press release provided to the local media. If the final millage rate set by the authority of the taxing jurisdiction for tax year 2023 does not exceed the rollback rate, I certify that the required "five year history and current digest" advertisement has been published in accordance with O.C.G.A. § 48-5-32 as evidenced	advertisements, notices, and public hearings have been conducted in accordance with O.C.G.A. §§ 48-5-32 and 48-5-32.1 as evidenced by the attached copies of the published "five year history and current digest" advertisement and the "Notice of Intent to Increase Taxes" showing the times and places when and where the required public hearings were held, and a copy of the press release provided to the local media. If the final millage rate set by the authority of the taxing jurisdiction for tax year 2023 does not exceed the rollback rate, I certify that the required "five year history and current digest" advertisement has been published in accordance with O.C.G.A. § 48-5-32 as evidenced by the attached copy of such advertised report.	·,				
the attached copies of the published "five year history and current digest" advertisement and the "Notice of Intent to Increase Taxes" showing the times and places when and where the required public hearings were held, and a copy of the press release provided to the local media. If the final millage rate set by the authority of the taxing jurisdiction for tax year 2023 does not exceed the rollback rate, I certify that the required "five year history and current digest" advertisement has been published in accordance with O.C.G.A. § 48-5-32 as evidenced	the attached copies of the published "five year history and current digest" advertisement and the "Notice of Intent to Increase Taxes" showing the times and places when and where the required public hearings were held, and a copy of the press release provided to the local media. If the final millage rate set by the authority of the taxing jurisdiction for tax year 2023 does not exceed the rollback rate, I certify that the required "five year history and current digest" advertisement has been published in accordance with O.C.G.A. § 48-5-32 as evidenced by the attached copy of such advertised report.			= :		
the times and places when and where the required public hearings were held, and a copy of the press release provided to the local media. If the final millage rate set by the authority of the taxing jurisdiction for tax year 2023 does not exceed the rollback rate, I certify that the required "five year history and current digest" advertisement has been published in accordance with O.C.G.A. § 48-5-32 as evidenced	If the final millage rate set by the authority of the taxing jurisdiction for tax year 2023 does not exceed the rollback rate, I certify that the required "five year history and current digest" advertisement has been published in accordance with O.C.G.A. § 48-5-32 as evidenced by the attached copy of such advertised report.		·			
If the final millage rate set by the authority of the taxing jurisdiction for tax year 2023 does not exceed the rollback rate, I certify that the required "five year history and current digest" advertisement has been published in accordance with O.C.G.A. § 48-5-32 as evidenced	If the final millage rate set by the authority of the taxing jurisdiction for tax year 2023 does not exceed the rollback rate, I certify that the required "five year history and current digest" advertisement has been published in accordance with O.C.G.A. § 48-5-32 as evidenced by the attached copy of such advertised report.			· -		
the required "five year history and current digest" advertisement has been published in accordance with O.C.G.A. § 48-5-32 as evidenced	the required "five year history and current digest" advertisement has been published in accordance with O.C.G.A. § 48-5-32 as evidenced by the attached copy of such advertised report.	tne times and places wh	ien and wnere the required p	oublic nearings were held, and a c	opy of the press release provided to	o the local media.
the required "five year history and current digest" advertisement has been published in accordance with O.C.G.A. § 48-5-32 as evidenced	the required "five year history and current digest" advertisement has been published in accordance with O.C.G.A. § 48-5-32 as evidenced by the attached copy of such advertised report.	If the final millage rate	et by the authority of the to	ving jurisdiction for tax year 2022	does not exceed the rollback rate. I	certify that
	by the attached copy of such advertised report.	ii die illiai lilliage rate s				
NY THE ALLACHED CONT OF JULII BUYET BIJER TENOTE.		the required "five year!			accordance with O.C.U.M. 3 40-J-	- us c v iu c i i c c u
	Responsible Party Title Date			, , , , , , , , , , , , , , , , , , , ,		
	DESIGNATION TO THE TIME					

Covington News: Please run this block ad: July 9, 2023 and July 16, 2023

CURRENT 2023 PROPERTY TAX DIGEST AND 5 YEAR HISTORY OF LEVY

The Mayor and Council of the City of Oxford do hereby announce that the millage rate will be set at a meeting to be held at the Oxford City Hall on August 7, 2023 at 7:00 PM. Pursuant to the requirements of O.C.G.A., 48-5-32, the Mayor and Council do hereby publish the following presentation of the current year's tax digest and levy, along with the history of the tax digest and levy for the past five years.

CITY OF OXFORD	<u>2018</u>	<u>2019</u>	<u>2020</u>	<u>2021</u>	<u>2022</u>	<u>2023</u>
Real & Personal	20,285,798	22,155,784	24,368,394	28,812,997	36,781,116	43,142,692
Motor Vehicles	824,640	729,820	593,120	500,270	458,960	447,030
Mobile Homes	480	480	480	480	480	480
Timber-100%					0	0
Heavy Duty Equipment				41,995	169,200	151,014
Gross Digest	21,110,918	22,886,084	24,961,994	29,355,742	37,409,756	43,741,216
Less M&O Exemptions	3,270,355	3,369,150	3,385,009	3,465,976	3,558,609	3,657,795
Net M&O Digest	17,840,563	19,516,934	21,576,985	25,889,766	33,851,147	40,083,421
Gross M&O Millage	22.710	22.860	23.611	20.945	20.419	19.815
Less Rollbacks	16.094	16.235	16.989	15.501	14.975	14.371
Net M&O Millage	6.622	6.622	6.622	5.444	5.444	5.444
Net Taxes Levied	\$118,140	\$129,241	\$142,883	\$140,944	\$184,286	\$218,214
Net Taxes \$ Increase	\$118,140	\$11,101	\$13,642	-\$1,939	\$43,342	\$33,928
Net Taxes % Increase	10.67%	9.40%	10.56%	-1.36%	30.75%	18.41%